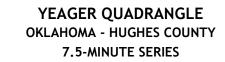
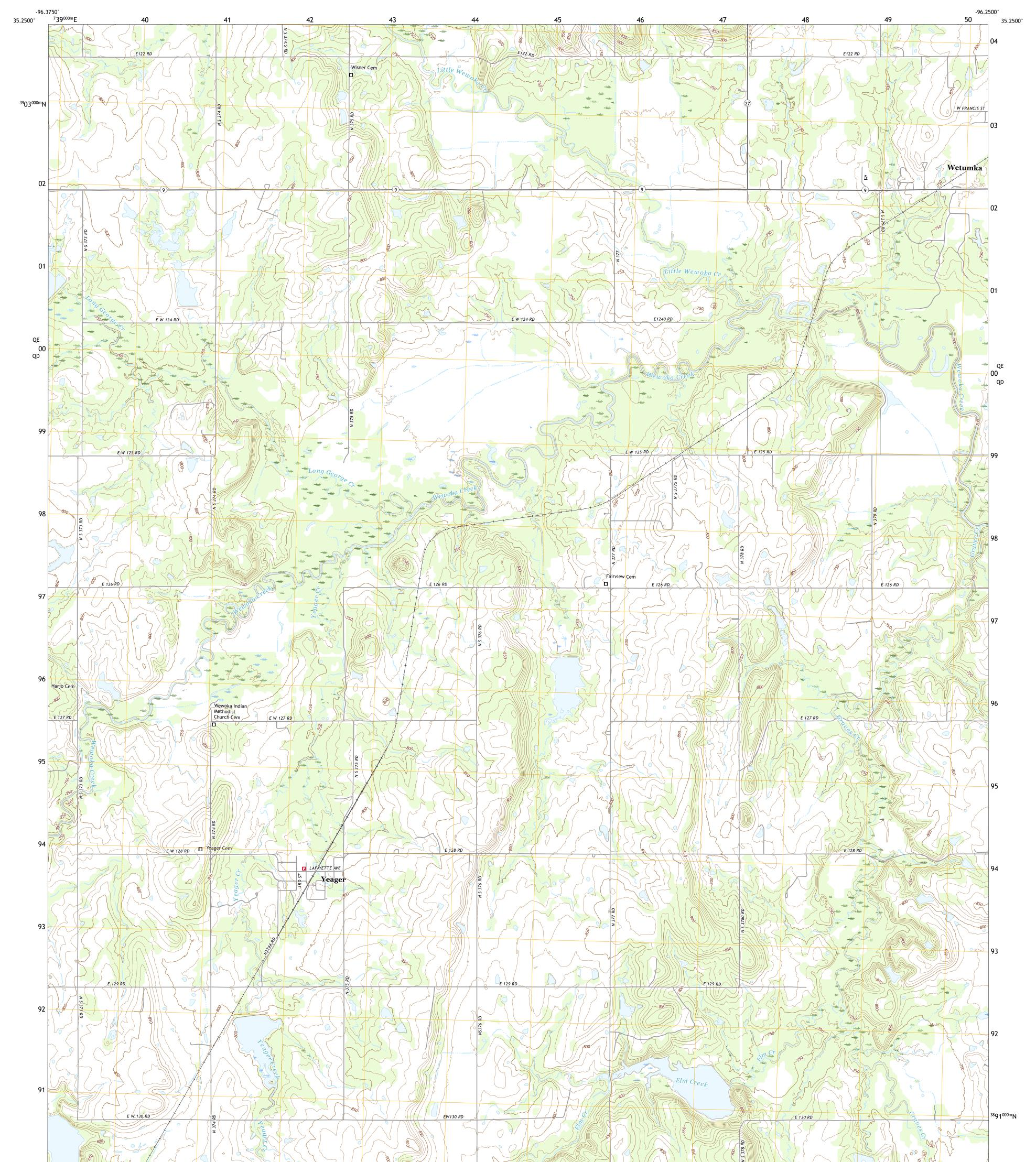


## U.S. DEPARTMENT OF THE INTERIOR U.S. GEOLOGICAL SURVEY





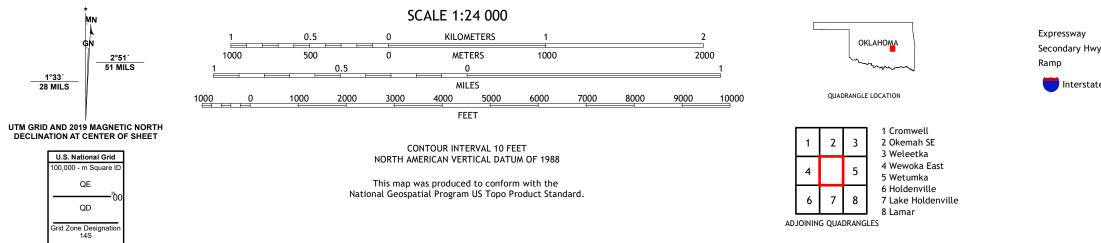




Produced by the United States Geological Survey North American Datum of 1983 (NAD83) World Geodetic System of 1984 (WGS84). Projection and 1 000-meter grid:Universal Transverse Mercator, Zone 14S This map is not a legal document. Boundaries may be generalized for this map scale. Private lands within government reservations may not be shown. Obtain permission before entering private lands.

Imagery..... Roads...... Names..... Hydrography.....National Hydrography Dataset, 2003 -Contours.....National Elevation Dataset, Boundaries......Multiple sources; see metadata file 2019 -Public Land Survey System Public Land Survey System..... Wetlands......FWS Nationa National Wetlands 1980 Wetlands..... Inventory

1°33´ 28 MILS



ROAD CLASSIFICATION Local Connector Local Road Secondary Hwy 🗕 \_\_\_\_\_ 4WD \_\_\_\_\_ US Route State Route lnterstate Route

YEAGER, OK

2022

