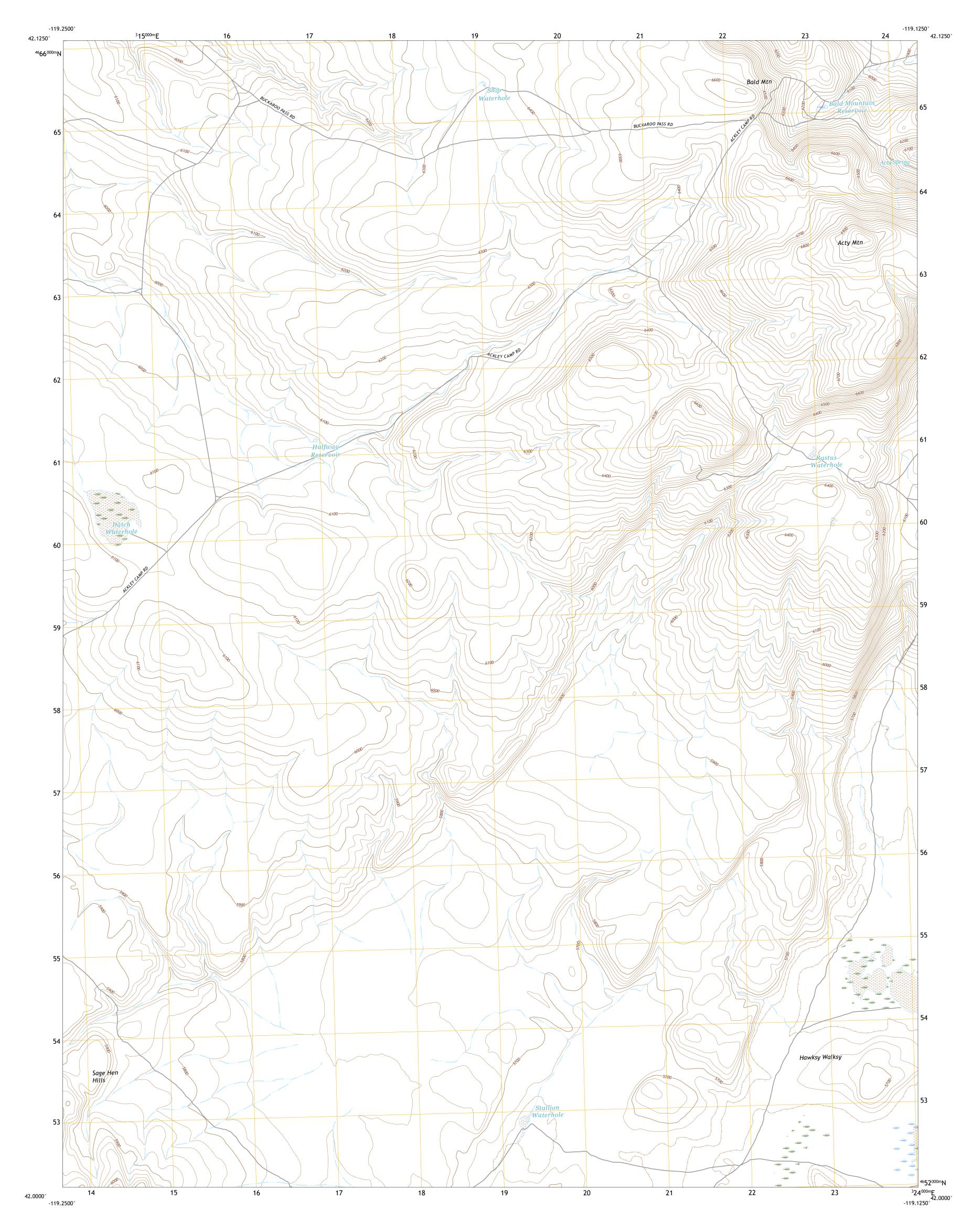
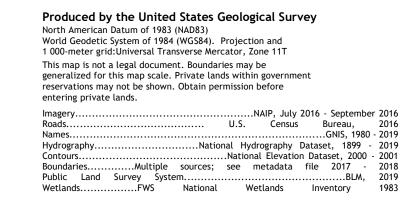

U.S. DEPARTMENT OF THE INTERIOR

U.S. GEOLOGICAL SURVEY

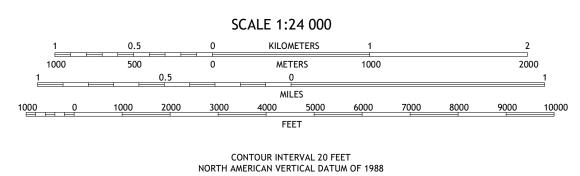






LG

Grid Zone Designation



This map was produced to conform with the National Geospatial Program US Topo Product Standard, 2011. A metadata file associated with this product is draft version 0.6.18



ADJOINING QUADRANGLES

4 Sage Hen Flats 5 Hawks Mountain

6 Sage Hen Hills 7 Big Spring Butte 8 Thousand Creek Spring

