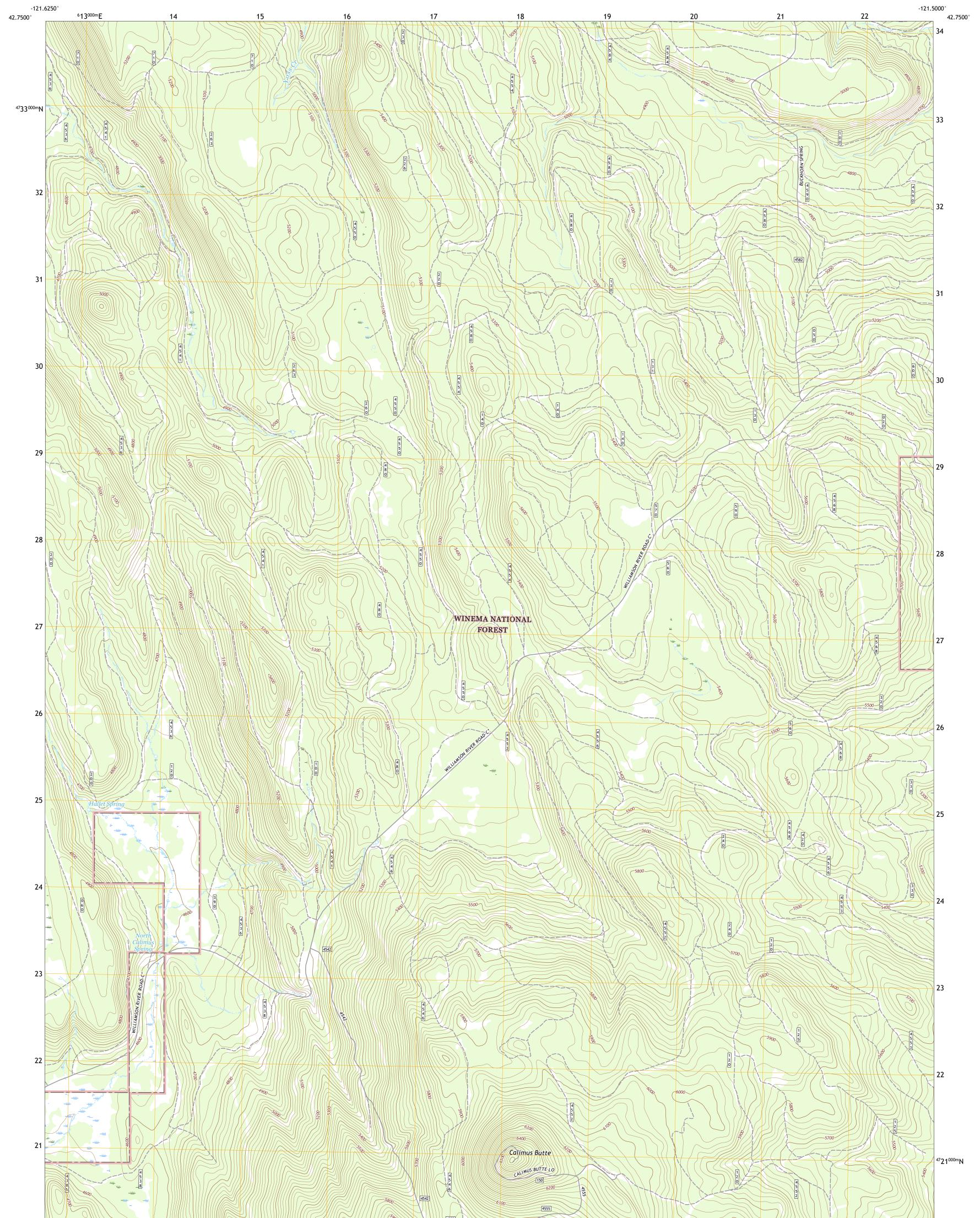





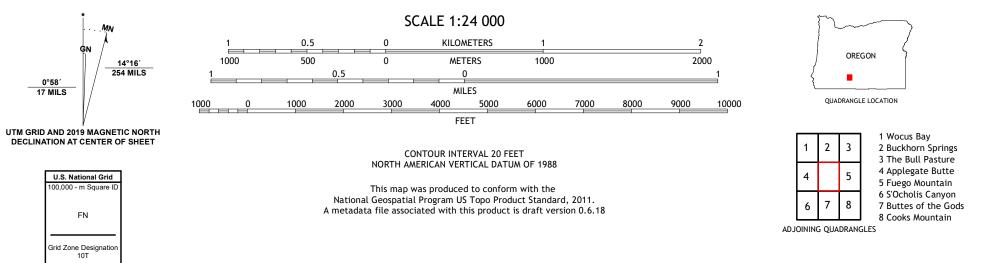
TOPEST SEPARE

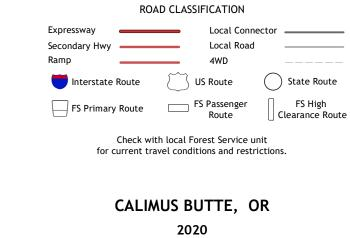
CALIMUS BUTTE QUADRANGLE OREGON - KLAMATH COUNTY 7.5-MINUTE SERIES





**Produced by the United States Geological Survey** North American Datum of 1983 (NAD83) World Geodetic System of 1984 (WGS84). Projection and 1 000-meter grid:Universal Transverse Mercator, Zone 10T This map is not a legal document. Boundaries may be generalized for this map scale. Private lands within government reservations may not be shown. Obtain permission before entering private lands.





## NSN. 7 6 4 3 0 1 6 3 8 9 4 9 6 NGA REF NO. US GS X 2 4 K 6 7 5 8