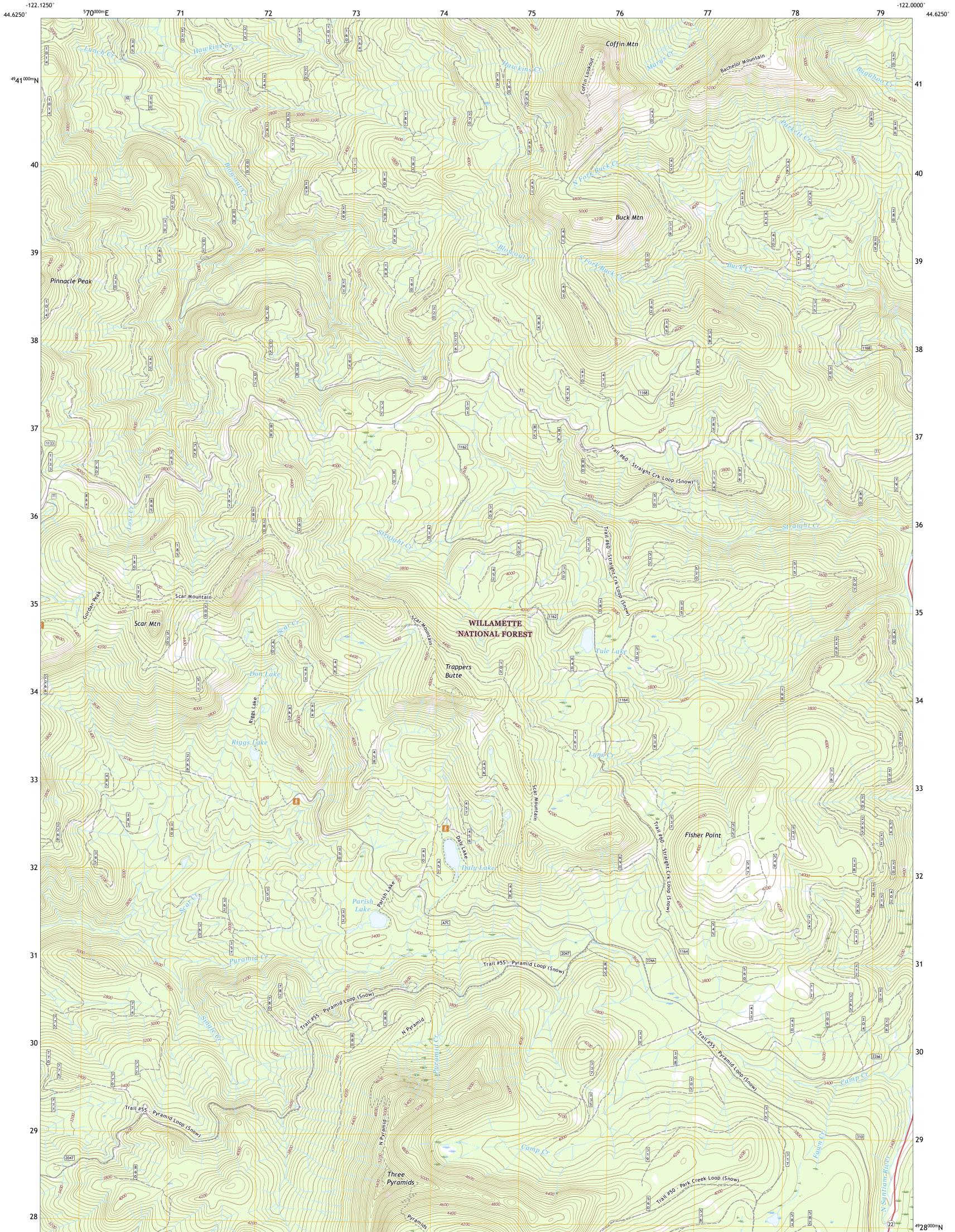


The National Map US Topo


COFFIN MOUNTAIN QUADRANGLE OREGON - LINN COUNTY 7.5-MINUTE SERIES

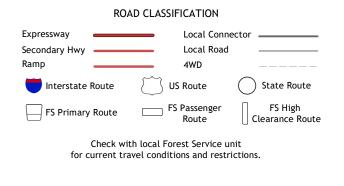




Produced by the United States Geological Survey North American Datum of 1983 (NAD83) World Geodetic System of 1984 (WGS84). Projection and 1 000-meter grid:Universal Transverse Mercator, Zone 10T This map is not a legal document. Boundaries may be generalized for this map scale. Private lands within government reservations may not be shown. Obtain permission before entering private lands.

Imagery	NAIP, June 2016 - September 2016
Roads	
Roads within US Fores	st Service LandsFSTopo Data
	with limited Forest Service updates, 2014
Names	GNIS, 1980
Hydrography	National Hydrography Dataset, 1899 - 2019
Contours	National Elevation Dataset, 1999 - 2001
BoundariesMultiple	e sources; see metadata file 2017 - 2018
Public Land Survey Syst	temBLM, 2019
WetlandsFWS	National Wetlands Inventory 1982





COFFIN MOUNTAIN, OR

2020

