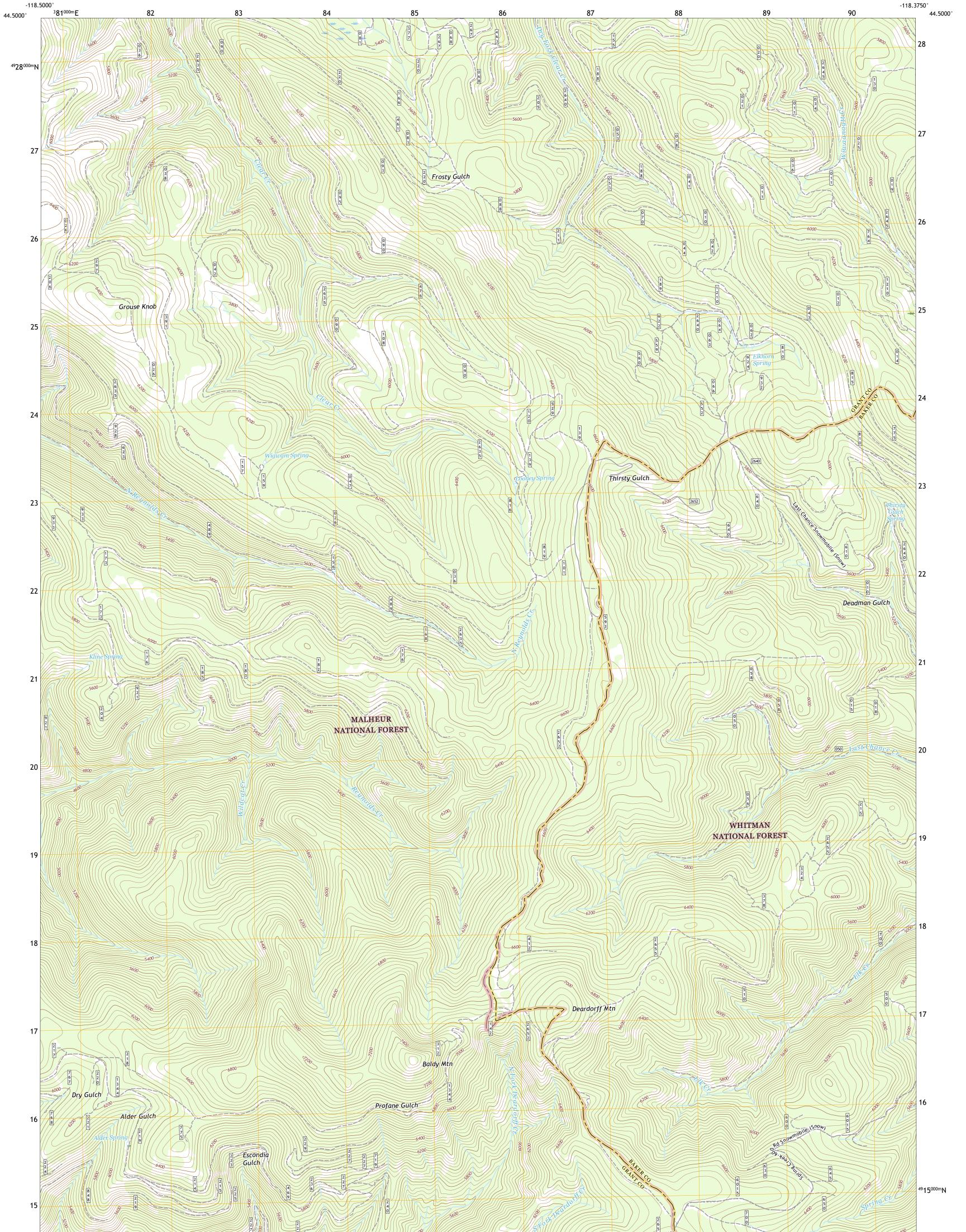




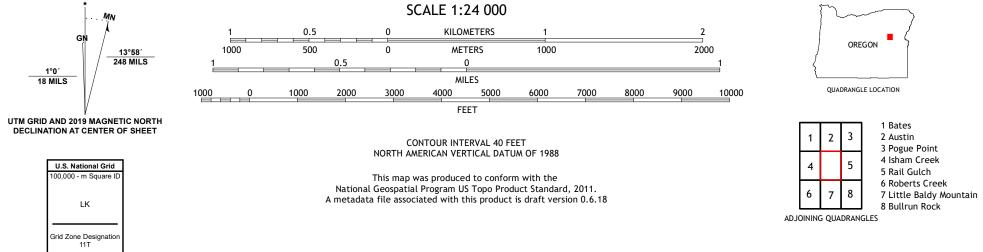
LOPEST STRUCT

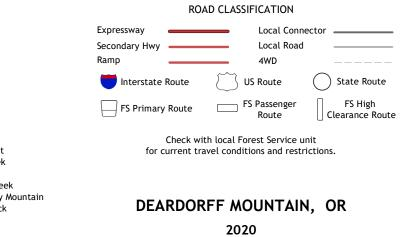
DEARDORFF MOUNTAIN QUADRANGLE OREGON 7.5-MINUTE SERIES





**Produced by the United States Geological Survey** North American Datum of 1983 (NAD83) World Geodetic System of 1984 (WGS84). Projection and 1 000-meter grid:Universal Transverse Mercator, Zone 11T This map is not a legal document. Boundaries may be generalized for this map scale. Private lands within government reservations may not be shown. Obtain permission before entering private lands.





## NSN. 7 6 4 3 0 1 6 3 8 9 6 8 2 NGA REF NO. US GS X 2 4 K 1 1 6 3 9