


44°15' 123°52'30" 435 436



7 320 000 FEET (OR N)

432

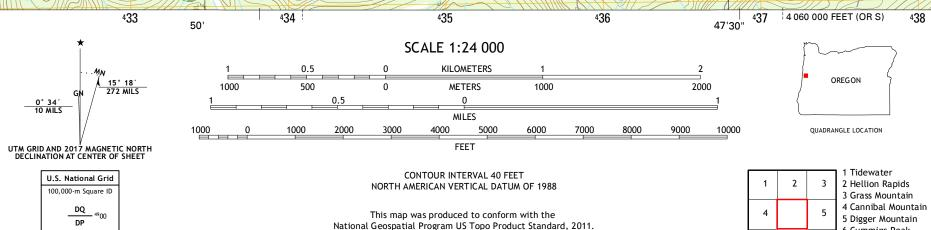
0° 34′ 10 MILS

Grid Zone Designation 10T

433

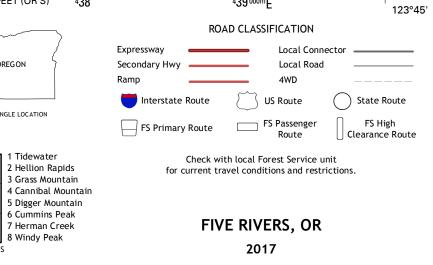
This map is not a legal document. Boundaries may be generalized for this map scale. Private lands within government reservations may not be shown. Obtain permission before entering private lands. Imagery...NAIP, October 2014

Roads	U.S. Census Bureau, 2015 - 2016
Roads within US	Forest Service LandsFSTopo Data
,	with limited Forest Service updates, 2012 - 2016
Names	GNIS, 2016
Hydrography	National Hydrography Dataset, 2014
Contours	National Elevation Dataset, 2013
Boundaries	Multiple sources; see metadata file 1972 - 2016
Public Land Survey	/ SystemBLM, 2016
WetlandsFWS	National Wetlands Inventory 1977 - 2014



434

This map was produced to conform with the National Geospatial Program US Topo Product Standard, 2011. A metadata file associated with this product is draft version 0.6.19



5

8

ADJOINING QUADRANGLES

439^{000m}E