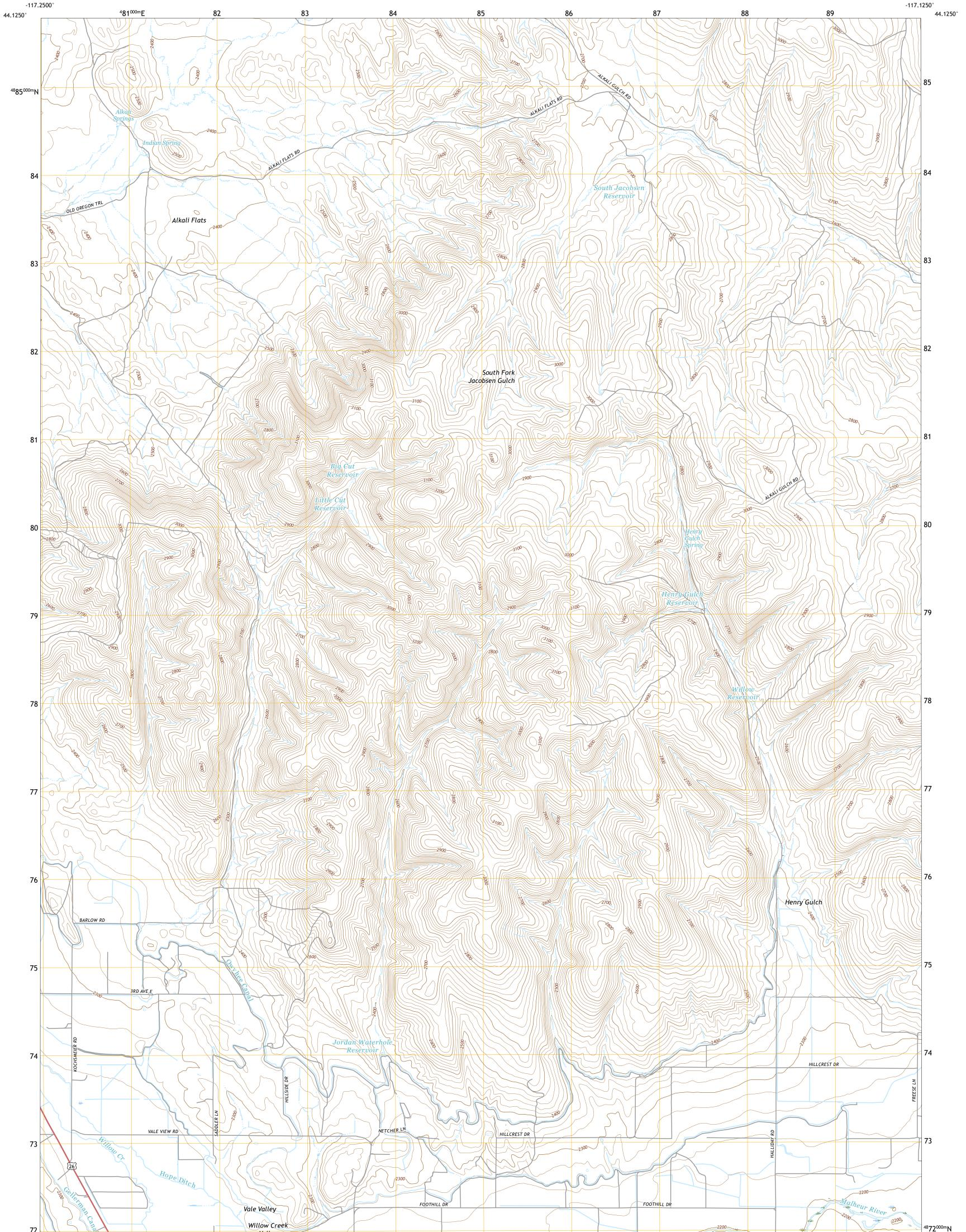



U.S. DEPARTMENT OF THE INTERIOR U.S. GEOLOGICAL SURVEY



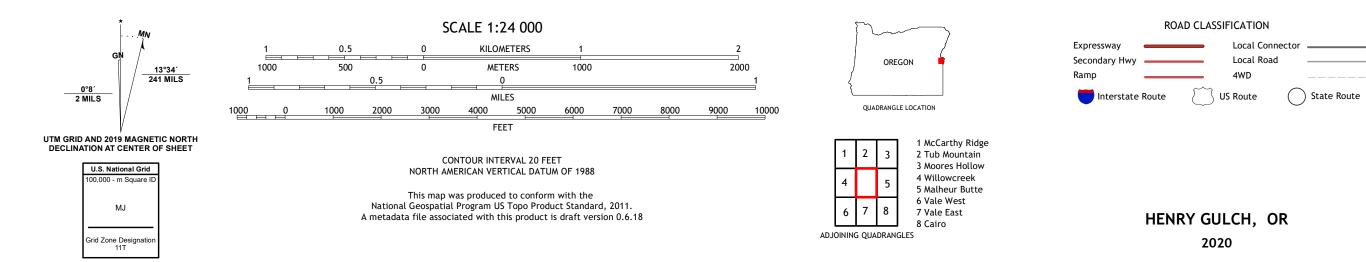
HENRY GULCH QUADRANGLE OREGON - MALHEUR COUNTY 7.5-MINUTE SERIES





Produced by the United States Geological Survey North American Datum of 1983 (NAD83) World Geodetic System of 1984 (WGS84). Projection and 1 000-meter grid:Universal Transverse Mercator, Zone 11T This map is not a legal document. Boundaries may be generalized for this map scale. Private lands within government reservations may not be shown. Obtain permission before entering private lands.

Imagery......NAIP, July 2016 - September 2016 Roads.......NAIP, July 2016 - September 2016 Names.......GNIS, 1980 - 2018 Hydrography......GNIS, 1980 - 2019 Contours.....National Hydrography Dataset, 1899 - 2019 Contours.....National Elevation Dataset, 2000 Boundaries.....Multiple sources; see metadata file 2017 - 2018 Public Land Survey System......BLM, 2019 Wetlands......FWS National Wetlands Inventory 1981 - 1983



NSN. 76430163390000 NGA REF NO. USGSX24K20129
