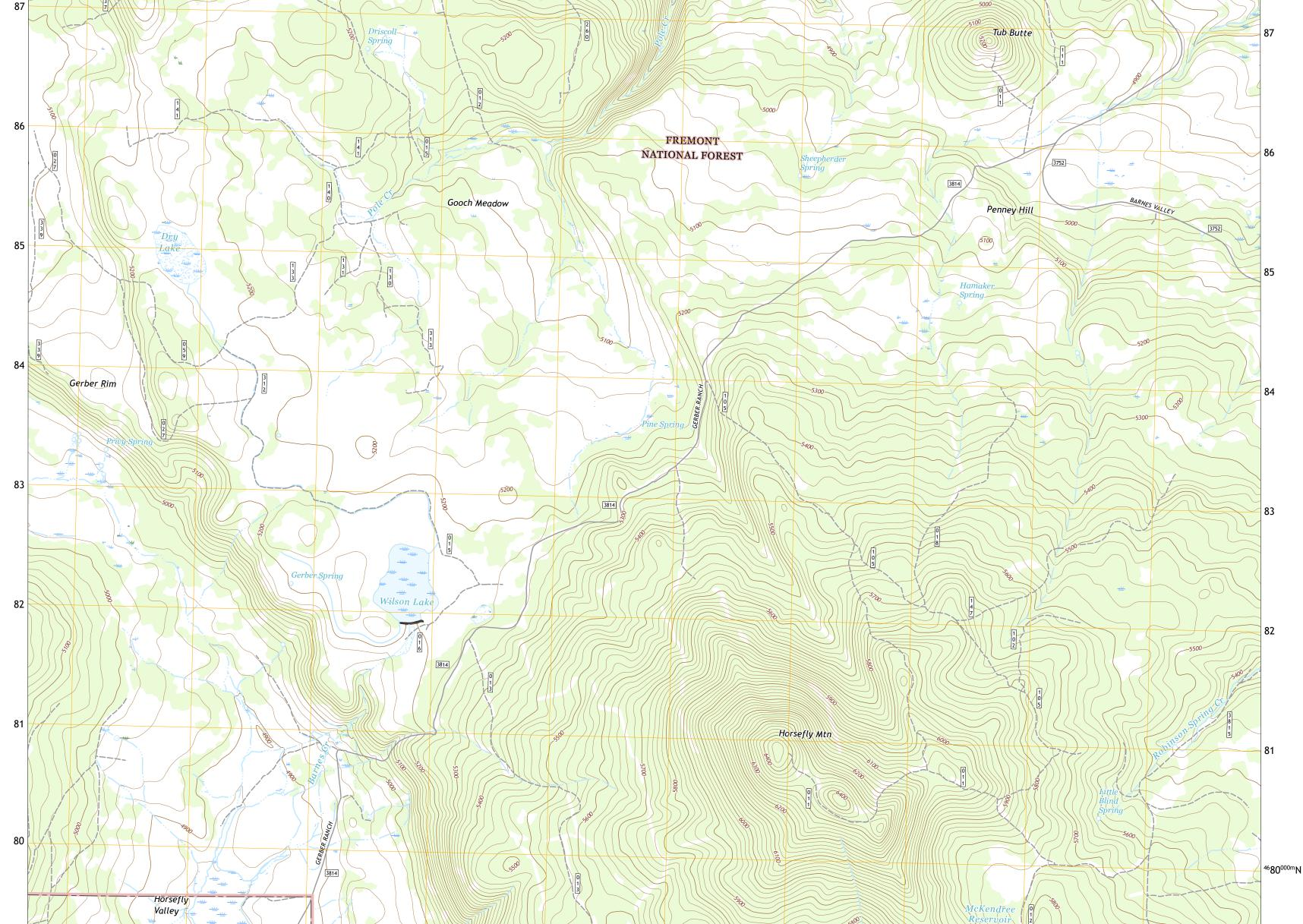


U.S. DEPARTMENT OF THE INTERIOR U.S. GEOLOGICAL SURVEY



UTS STRIKE

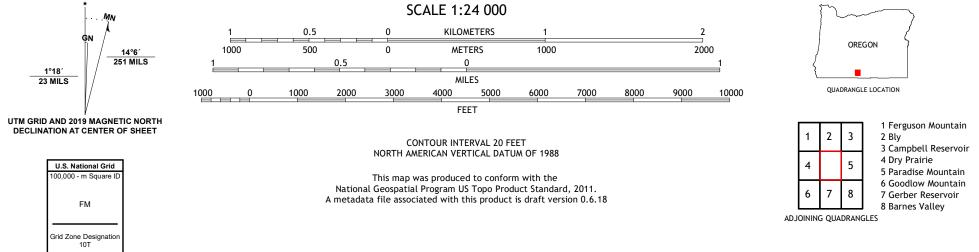
HORSEFLY MOUNTAIN QUADRANGLE OREGON - KLAMATH COUNTY

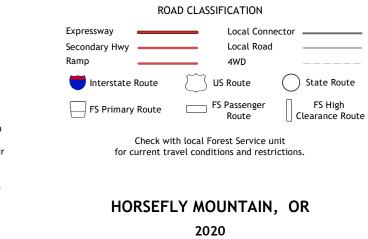




Produced by the United States Geological Survey North American Datum of 1983 (NAD83) World Geodetic System of 1984 (WGS84). Projection and 1 000-meter grid:Universal Transverse Mercator, Zone 10T This map is not a legal document. Boundaries may be generalized for this map scale. Private lands within government reservations may not be shown. Obtain permission before entering private lands.

.....NAIP, June 2016 - September 2016 Imagery.... Roads.....





NSN. 7 6 4 3 0 1 6 3 9 0 0 3 8 NGA REF NO. US GS X 2 4 K 2 1 1 0 9