



1000 0

MN 15°11 270 MILS

G

UTM GRID AND 2017 MAGNETIC NORTH DECLINATION AT CENTER OF SHEET

U.S. National Grid

100,000-m Square II

⁴00 CP DP

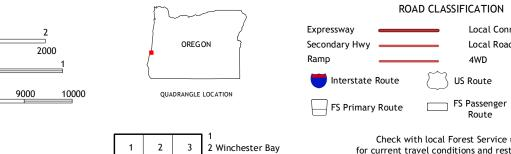
Grid Zone Designation 10T

0° 49′ 15 MILS

1 0.5 0 1000 500 0

1000

1 0.5 0



3 Reedsport 4 Lakeside OE W 5 Trail Butte

6 Empire

7 North Bend

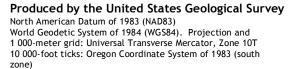
8 Allegany

7 8

ADJOINING QUADRANGLES

(400

407



43°30'

This map is not a legal document. Boundaries may be generalized for this map scale. Private lands within government reservations may not be shown. Obtain permission before entering private lands.

entering private tands.
ImageryNAIP, October 2014
Roads U.S. Census Bureau, 2015 - 2016
Roads within US Forest Service LandsFSTopo Data
with limited Forest Service updates, 2012 - 2016
NamesGNIS, 2016
HydrographyNational Hydrography Dataset, 2014
Contours Dational Elevation Dataset, 1999
BoundariesMultiple sources; see metadata file 1972 - 2016
Public Land Survey SystemBLM, 2016
WetlandsFWS National Wetlands Inventory 1977 - 2014

2000 4000 5000 7000 FEET CONTOUR INTERVAL 40 FEET NORTH AMERICAN VERTICAL DATUM OF 1988

KILOMETERS

METERS

MILES

1000

6000

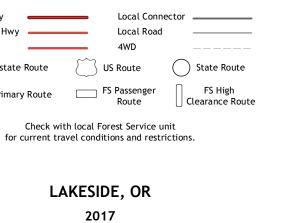
8000

0

0

3000

This map was produced to conform with the National Geospatial Program US Topo Product Standard, 2011. A metadata file associated with this product is draft version 0.6.19



408000mE

43°30'

_____ റെ ത

4 7 3

NSN. 7643016390 NGA REF NO. USGSX24K2

124°07'30"