
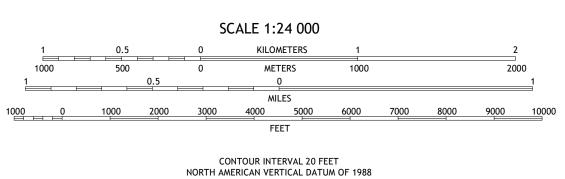


U.S. DEPARTMENT OF THE INTERIOR
U.S. GEOLOGICAL SURVEY

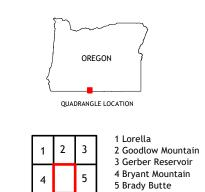


FM

Grid Zone Designati 10T



This map was produced to conform with the National Geospatial Program US Topo Product Standard, 2011. A metadata file associated with this product is draft version 0.6.18



ADJOINING QUADRANGLES

6 Newell 7 Carr Butte

8 Sagebrush Butte

