


NYE, OR

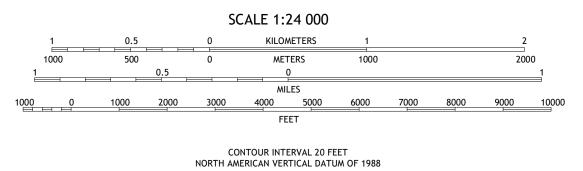
2020

U.S. DEPARTMENT OF THE INTERIOR
U.S. GEOLOGICAL SURVEY

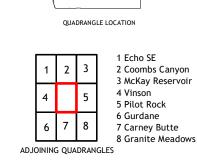


LL

Grid Zone Designation



This map was produced to conform with the National Geospatial Program US Topo Product Standard, 2011. A metadata file associated with this product is draft version 0.6.18



OREGON