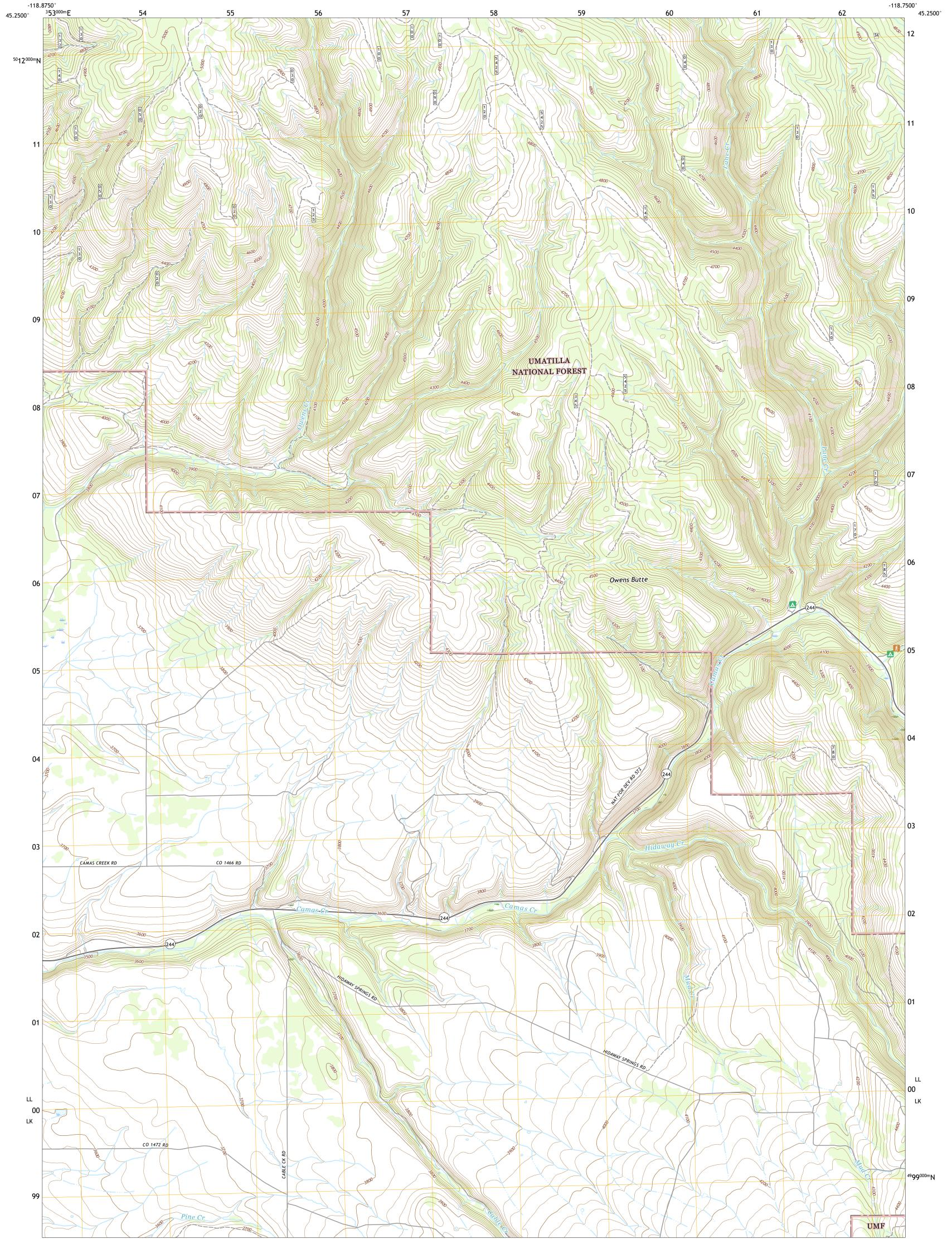




UTS STRIKE

OWENS BUTTE QUADRANGLE OREGON - UMATILLA COUNTY 7.5-MINUTE SERIES





Produced by the United States Geological Survey North American Datum of 1983 (NAD83) World Geodetic System of 1984 (WGS84). Projection and 1 000-meter grid:Universal Transverse Mercator, Zone 11T This map is not a legal document. Boundaries may be generalized for this map scale. Private lands within government reservations may not be shown. Obtain permission before entering private lands.

.....NAIP, July 2016 - September 2016

 Imagery
 NAIP, July 2016 - September 2016

 Roads
 U.S. Census Bureau, 2016

 Roads within US Forest Service Lands
 FSTopo Data

 with limited Forest Service updates, 2014

 Names
 GNIS, 1980

 Hydrography
 National Hydrography Dataset, 1899 - 2019


 Contours
 National Elevation Dataset, 1999 - 2000

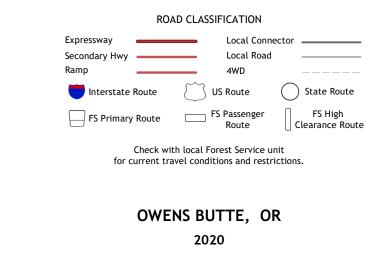
 Boundaries
 Multiple sources; see metadata file 2017 - 2018

 Public Land Survey System
 BLM, 2019

 Wetlands
 Inventory 1981

Imagery..... Roads.....





3 Tamarack Gulch 4 Ukiah

6 Bridge Creek

7 Ukiah SE

