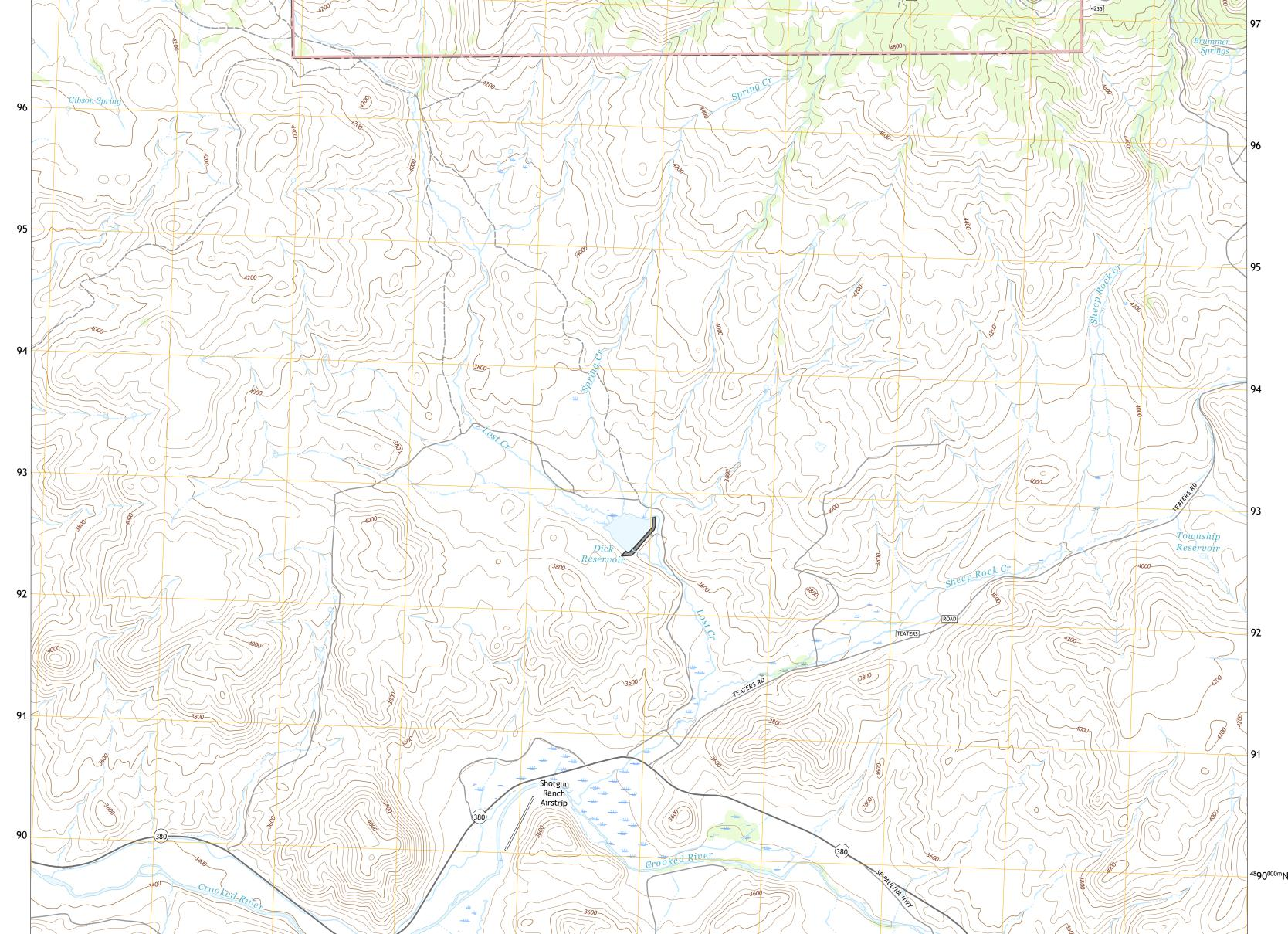



Source and a sourc

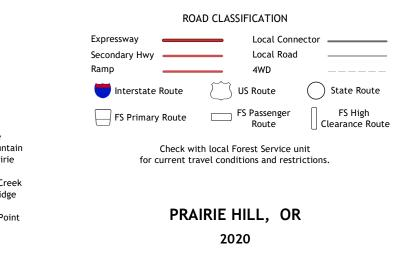




Produced by the United States Geological Survey North American Datum of 1983 (NAD83) World Geodetic System of 1984 (WGS84). Projection and 1 000-meter grid:Universal Transverse Mercator, Zone 10T This map is not a legal document. Boundaries may be generalized for this map scale. Private lands within government reservations may not be shown. Obtain permission before entering private lands.

97





NSN. 7 6 4 3 0 1 6 3 9 0 5 4 1 NGA REF NO. US GS X 2 4 K 3 6 3 2 1