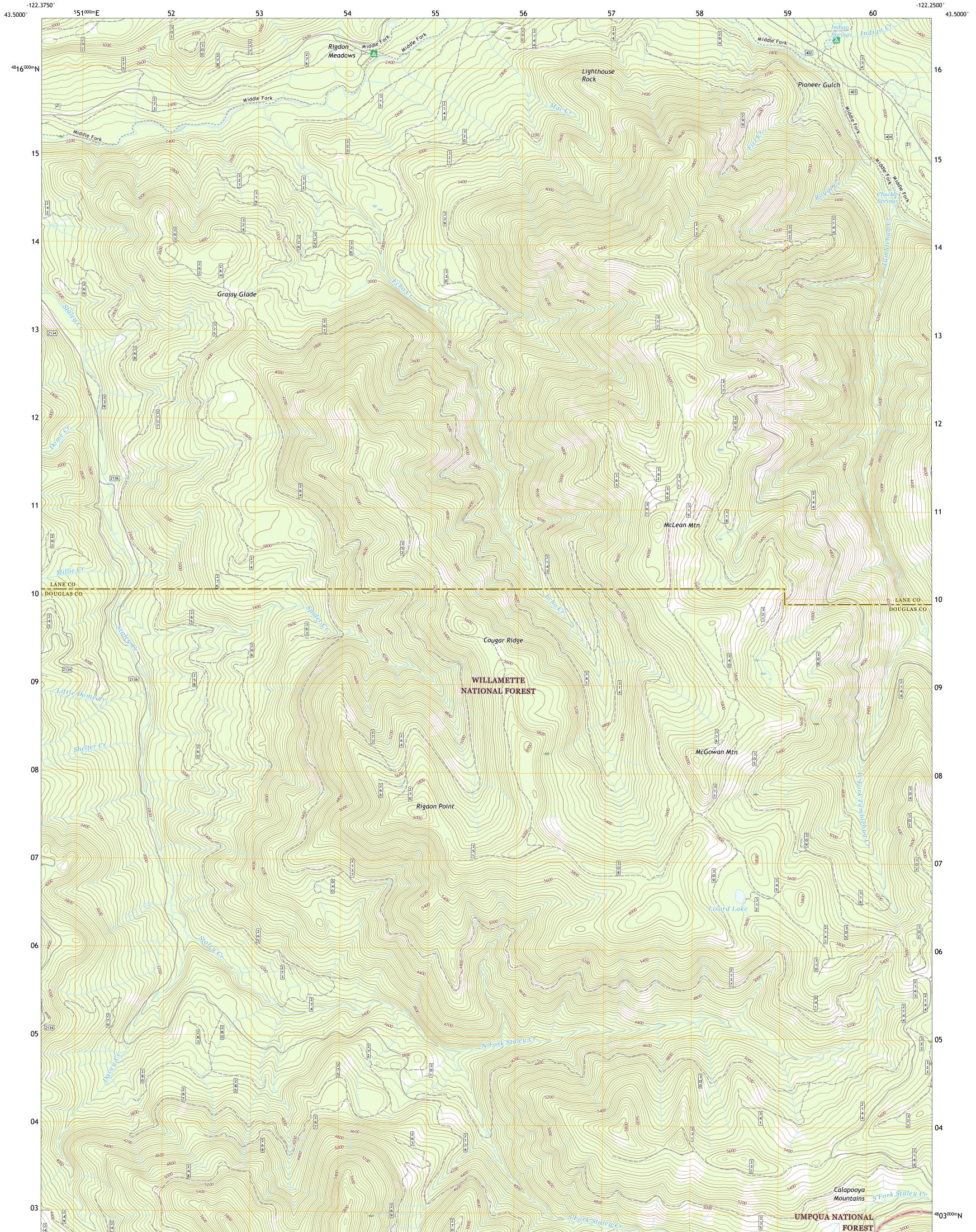




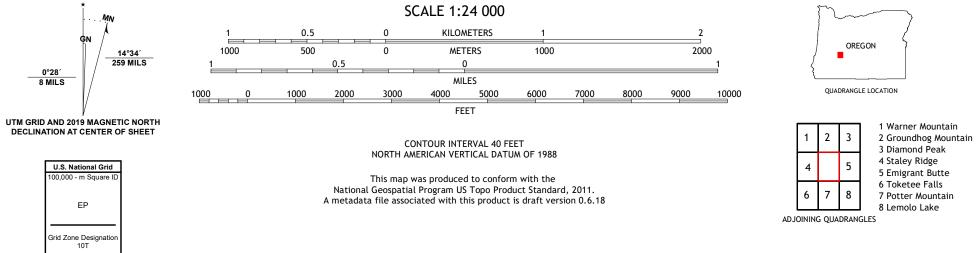
UL SE BUT SE RIGDON POINT QUADRANGLE OREGON 7.5-MINUTE SERIES

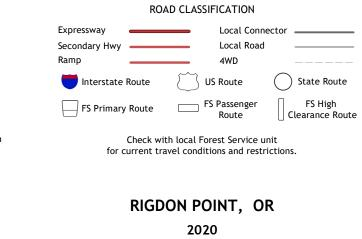




**Produced by the United States Geological Survey** North American Datum of 1983 (NAD83) World Geodetic System of 1984 (WGS84). Projection and 1 000-meter grid:Universal Transverse Mercator, Zone 10T This map is not a legal document. Boundaries may be generalized for this map scale. Private lands within government reservations may not be shown. Obtain permission before entering private lands.

Imagery.......NAIP, June 2016 - September 2016 Roads......U.S. Census Bureau, Not Available Roads within US Forest Service Lands........FSTopo Data with limited Forest Service updates, 2014 Names......GNIS, 1980 - 2014 Hydrography......Rational Hydrography Dataset, 2003 - 2019 Contours......National Elevation Dataset, 1999 Boundaries......Multiple sources; see metadata file 2017 - 2018 Public Land Survey System.......BLM, 2019 Wetlands......FWS National Wetlands Inventory 1982





## NSN. 7643016390601 NGA REF NO. US GS X 24 K 3 7914