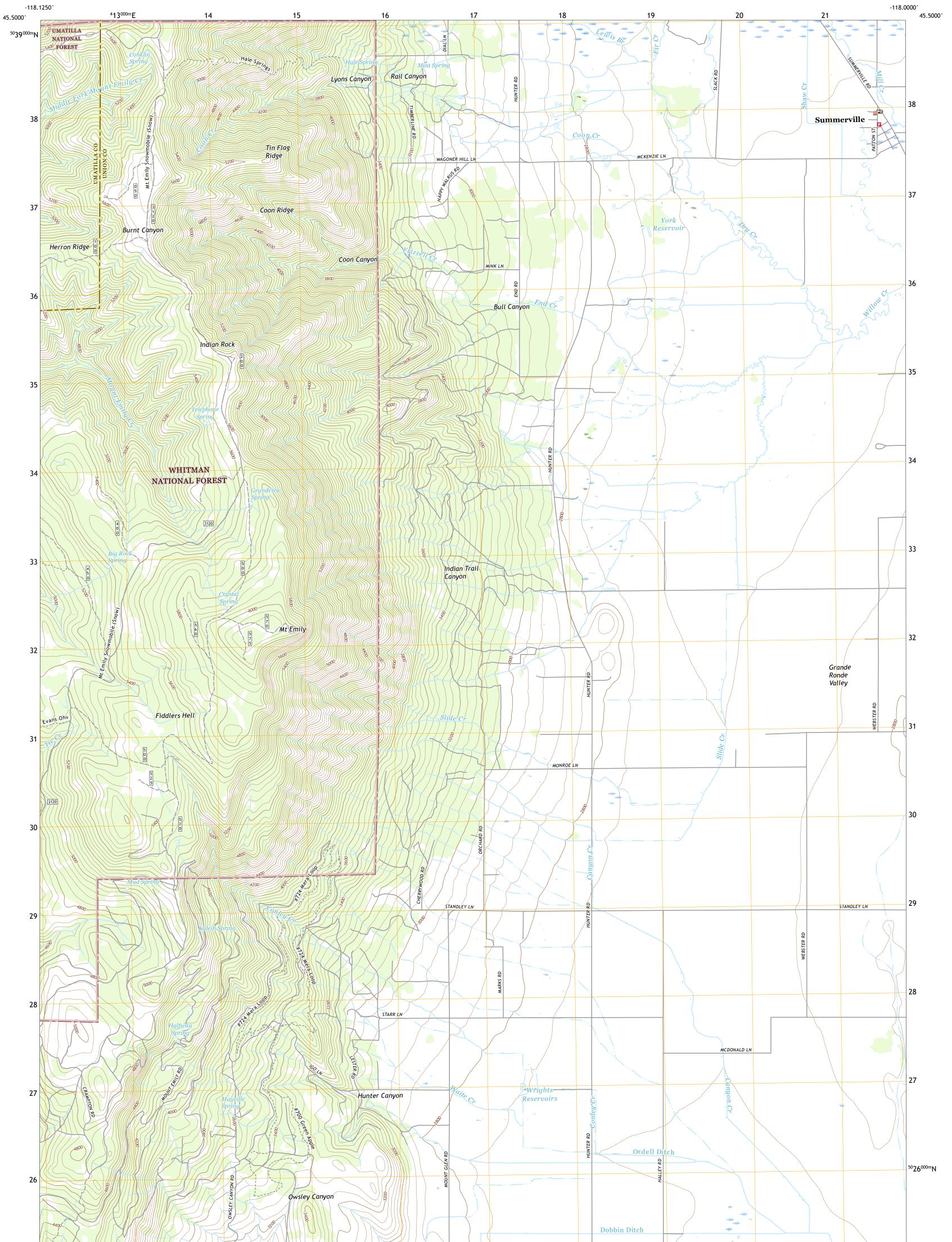


The National Map US Topo

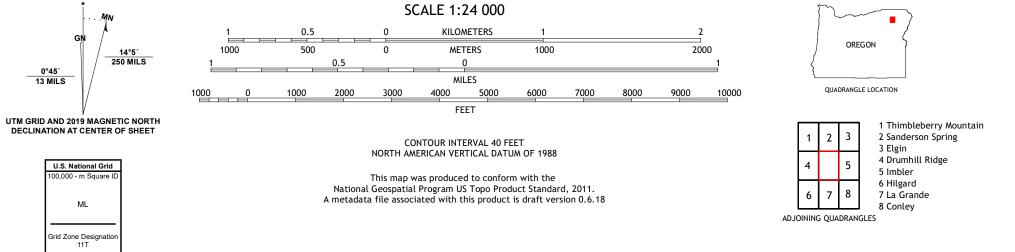
ULST SERVICE ULST SERVICE SUMMERVILLE QUADRANGLE OREGON 7.5-MINUTE SERIES

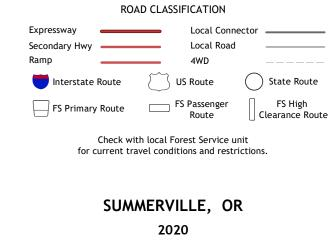




Produced by the United States Geological Survey North American Datum of 1983 (NAD83) World Geodetic System of 1984 (WGS84). Projection and 1 000-meter grid:Universal Transverse Mercator, Zone 11T This map is not a legal document. Boundaries may be generalized for this map scale. Private lands within government reservations may not be shown. Obtain permission before entering private lands.

Imagery.NAIP, July 2016 - September 2016Roads.U.S. Census Bureau, 2016Roads within US Forest Service Lands.FSTopo Datawith limited Forest Service updates, 2013 - 2014Names.GNIS, 1980 - 2019Hydrography.National Hydrography Dataset, 2003 - 2019Contours.National Elevation Dataset, 2000 - 2011Boundaries.Multiple sources; see metadata file 2017 - 2018Public Land Survey System.BLM, 2019Wetlands.FWS National Wetlands Inventory 1981





NSN. 7643016390830 NGA REF NO. USGSX24K43738