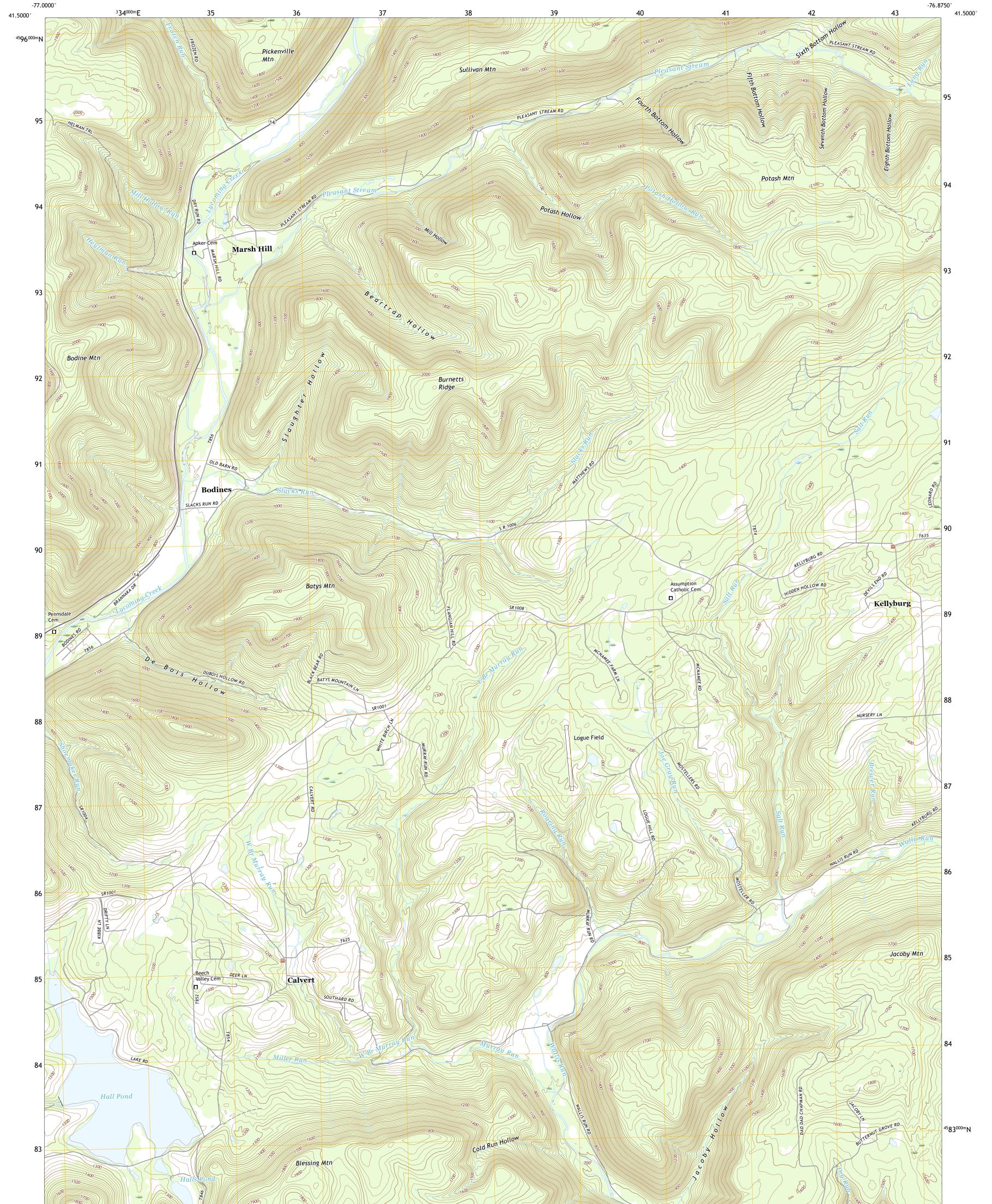
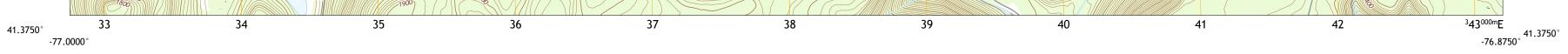




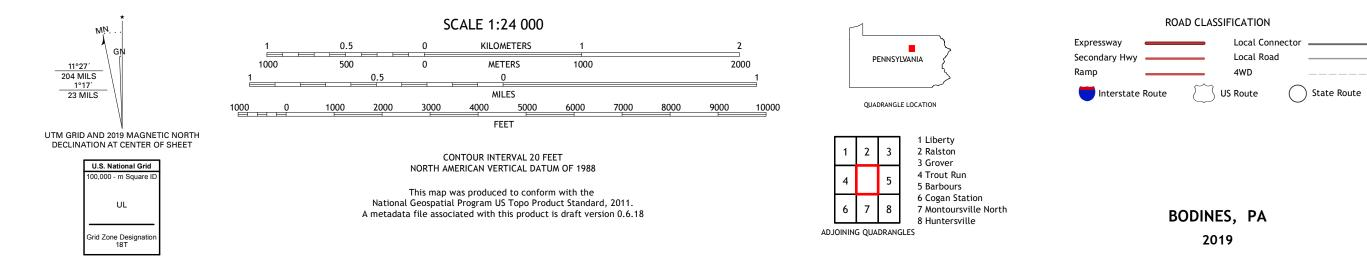
BODINES QUADRANGLE PENNSYLVANIA - LYCOMING COUNTY 7.5-MINUTE SERIES





Produced by the United States Geological Survey North American Datum of 1983 (NAD83) World Geodetic System of 1984 (WGS84). Projection and 1 000-meter grid:Universal Transverse Mercator, Zone 18T This map is not a legal document. Boundaries may be generalized for this map scale. Private lands within government reservations may not be shown. Obtain permission before entering private lands.

Imagery......NAIP, June 2017 - December 2017Roads.....U.S.CensusWares......GNIS, 1979 - 2019Hydrography.....NationalHydrography Dataset, 1899 - 2018Contours.....NationalElevationDataset, 2019Boundaries.....Multiplesources; seeWetlands.....FWSNationalWetlandsInventory1978



## NSN. 7 6 4 3 0 1 6 3 9 1 1 6 4 NGA REF NO. US GSX 2 4 K 4 6 6