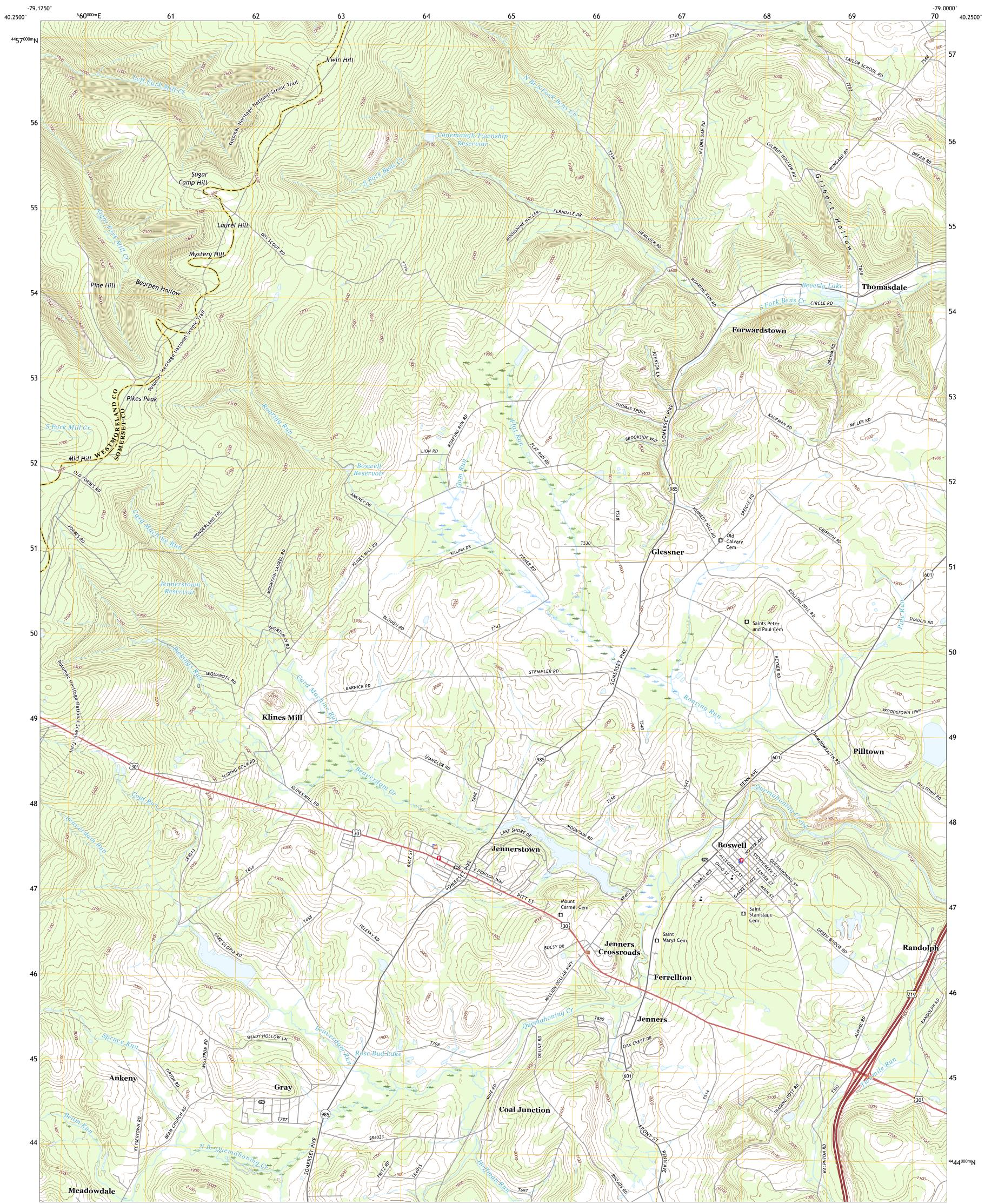
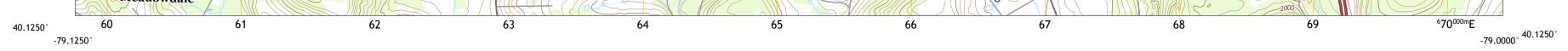





BOSWELL QUADRANGLE PENNSYLVANIA 7.5-MINUTE SERIES





Produced by the United States Geological Survey North American Datum of 1983 (NAD83) World Geodetic System of 1984 (WGS84). Projection and 1 000-meter grid:Universal Transverse Mercator, Zone 17T This map is not a legal document. Boundaries may be generalized for this map scale. Private lands within government reservations may not be shown. Obtain permission before entering private lands.

.....NAIP, September 2017 - December 2017 U.S. Census Bureau, 2016GNIS, 1979 - 2019National Hydrography Dataset, 1899 - 2019National Elevation Dataset, 2010Multiple sources; see metadata file 2017 - 2018 Imagery.... Roads..... Names..... Hydrography..... Contours.. Boundaries... 1977 ..FWS Wetlands... National Wetlands Inventory



NSN. 7643016391167 NGA REF NO. USGSX24K4937

Local Connector

_

State Route

Local Road

4WD

2019