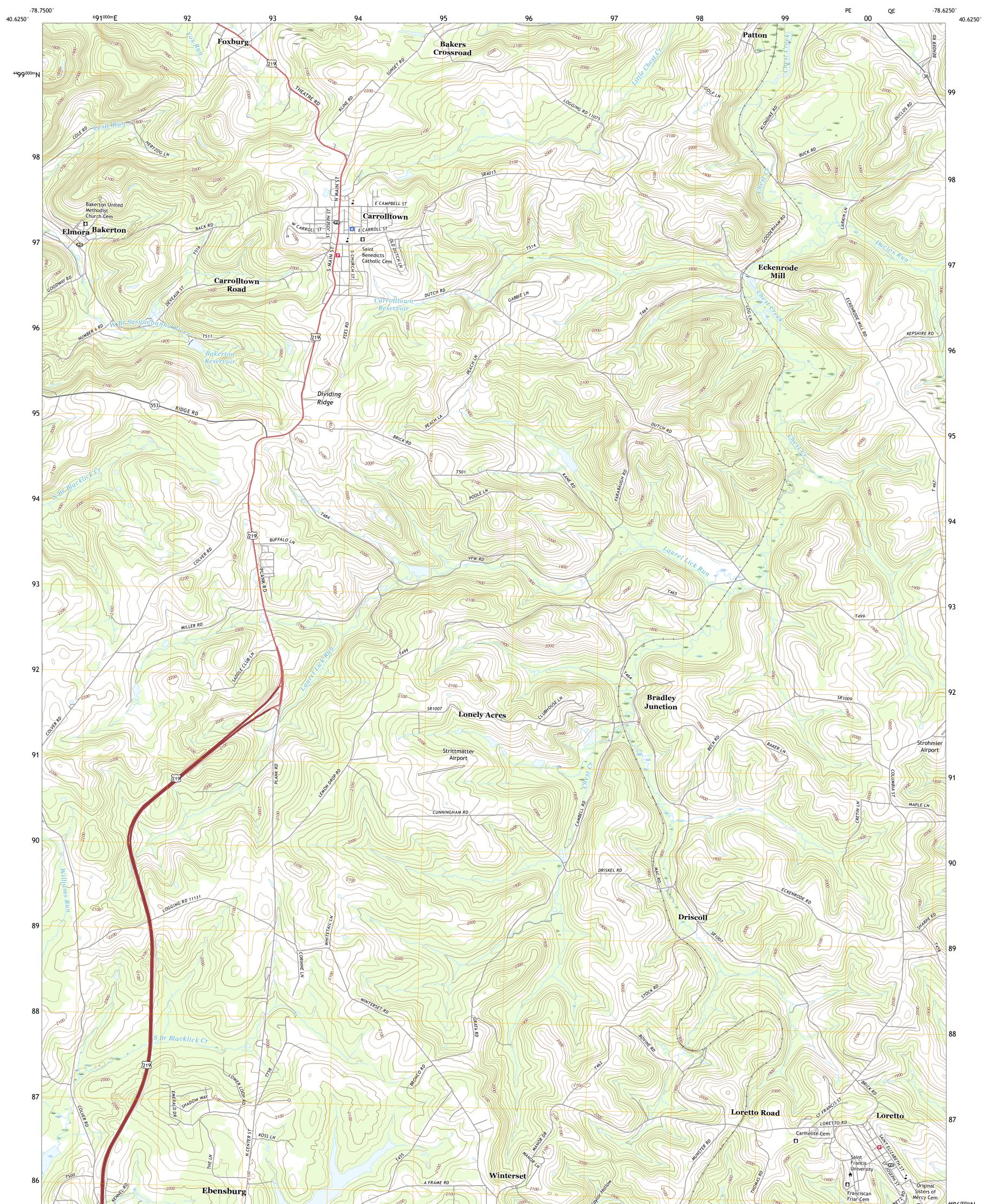
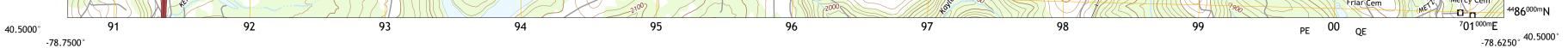


U.S. DEPARTMENT OF THE INTERIOR U.S. GEOLOGICAL SURVEY



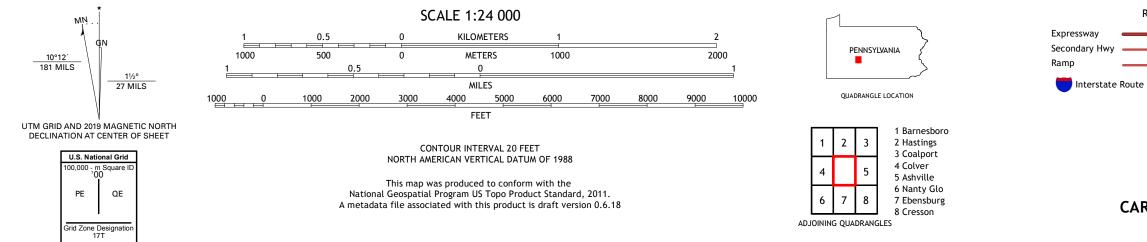






Produced by the United States Geological Survey North American Datum of 1983 (NAD83) World Geodetic System of 1984 (WGS84). Projection and 1 000-meter grid:Universal Transverse Mercator, Zone 17T This map is not a legal document. Boundaries may be generalized for this map scale. Private lands within government reservations may not be shown. Obtain permission before entering private lands.

Imagery......NAIP, September 2017 - December 2017Roads......U.S.CensusBureau,2016Names......GNIS, 1979 - 2019OfferDecember 2017Hydrography.....NationalHydrographyDataset,18992019Contours.....NationalElevationDataset,2010Boundaries.....Multiplesources;seemetadatafile2017-2018Wetlands......FWSNationalWetlandsInventory1977-1981



 Expressway
 Local Connector

 Secondary Hwy
 Local Road

 Ramp
 4WD

 Interstate Route
 US Route
 State Route

CARROLLTOWN, PA 2019

NSN. 7 6 4 3 0 1 6 3 9 1 2 0 4 NGA REF NO. US GS X 2 4 K 7 4 1 3