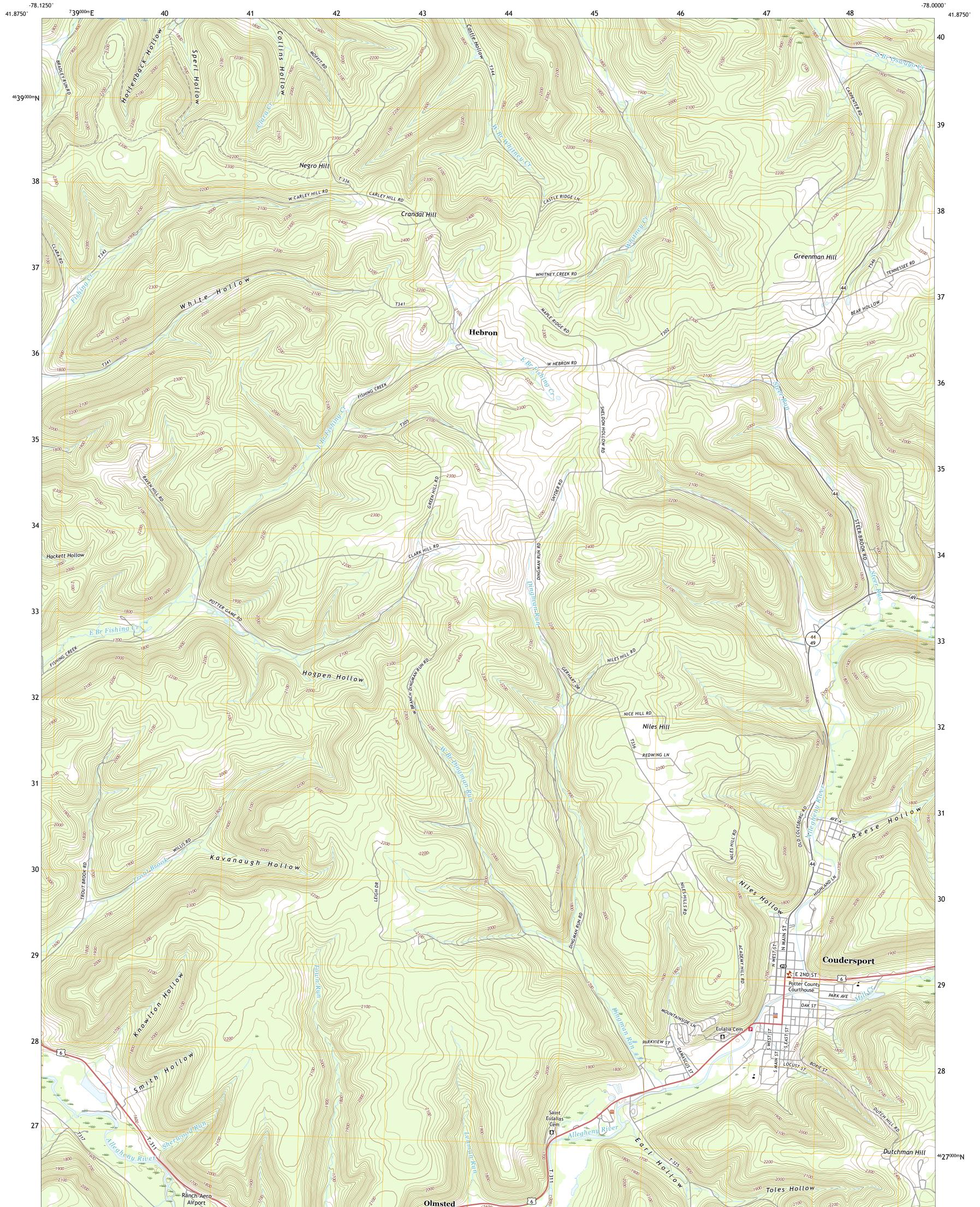





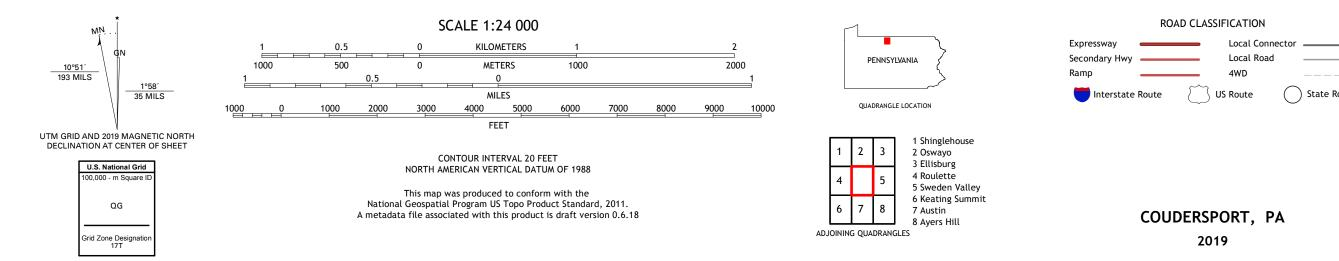
COUDERSPORT QUADRANGLE PENNSYLVANIA - POTTER COUNTY 7.5-MINUTE SERIES





Produced by the United States Geological Survey North American Datum of 1983 (NAD83) World Geodetic System of 1984 (WGS84). Projection and 1 000-meter grid:Universal Transverse Mercator, Zone 17T This map is not a legal document. Boundaries may be generalized for this map scale. Private lands within government reservations may not be shown. Obtain permission before entering private lands.

Imagery.... Roads..... Names.....NAIP, June 2017 - December 2017 U.S. Census Bureau, 2016GNIS, 1979 - 2016National Hydrography Dataset, 2002 - 2019National Elevation Dataset, 2010Multiple sources; see metadata file 2017 - 2018 Hydrography..... Contours.. Boundaries... ..FWS Wetlands 1977 Wetlands... National Inventory



NSN. 7 6 4 3 0 1 6 3 9 1 3 2 5 NGA REF NO. US GS X 2 4 K 1 0 3 3 0

State Route