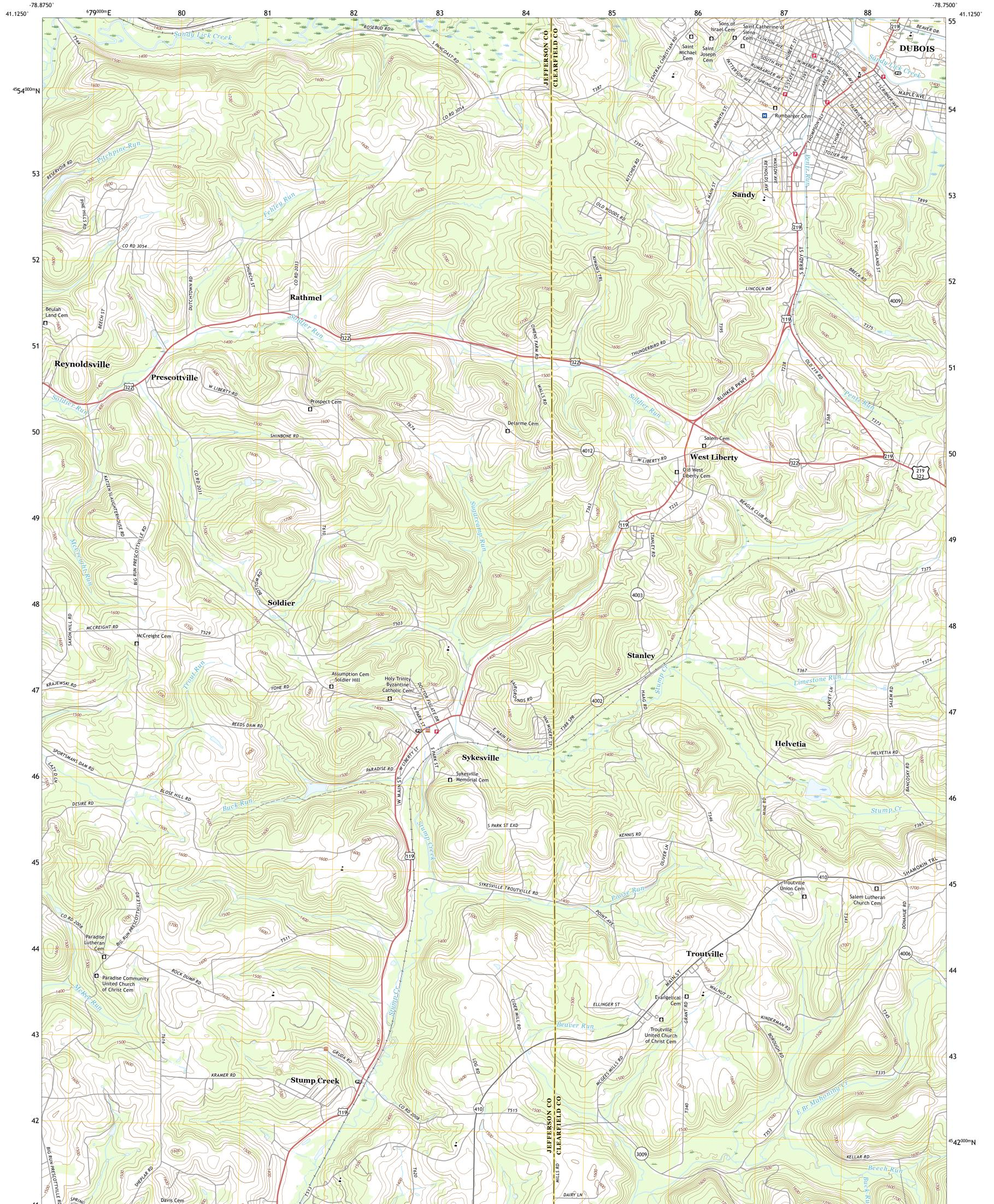
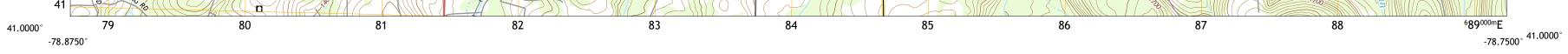


U.S. DEPARTMENT OF THE INTERIOR U.S. GEOLOGICAL SURVEY



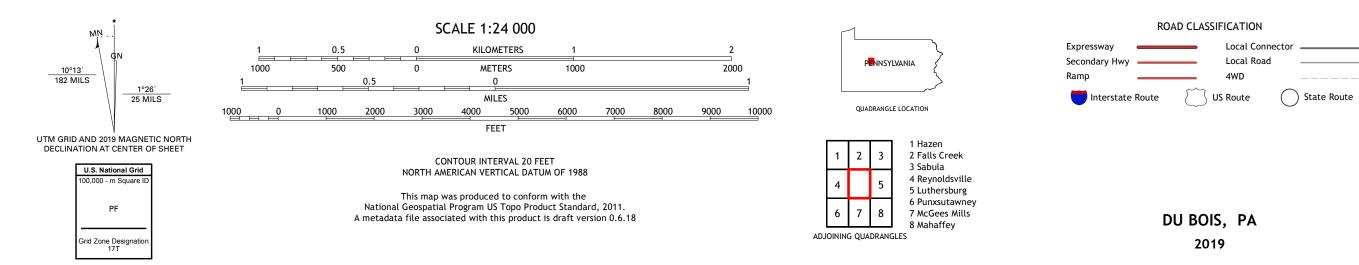
DU BOIS QUADRANGLE PENNSYLVANIA 7.5-MINUTE SERIES





Produced by the United States Geological Survey North American Datum of 1983 (NAD83) World Geodetic System of 1984 (WGS84). Projection and 1 000-meter grid:Universal Transverse Mercator, Zone 17T This map is not a legal document. Boundaries may be generalized for this map scale. Private lands within government reservations may not be shown. Obtain permission before entering private lands.

Imagery.... Roads..... Names..... ...NAIP, June 2017 - December 2017 U.S. Census Bureau, 2016GNIS, 1979 - 2019National Hydrography Dataset, 2004 - 2019National Elevation Dataset, 2010Multiple sources; see metadata file 2017 - 2018 Hydrography..... Contours.. Boundaries... ..FWS National Wetlands Inventory 1981 - 1988 Wetlands...



NSN. 7 6 4 3 0 1 6 3 9 1 3 5 7 NGA REF NO. US GS X 2 4 K 1 2 8 8 7
