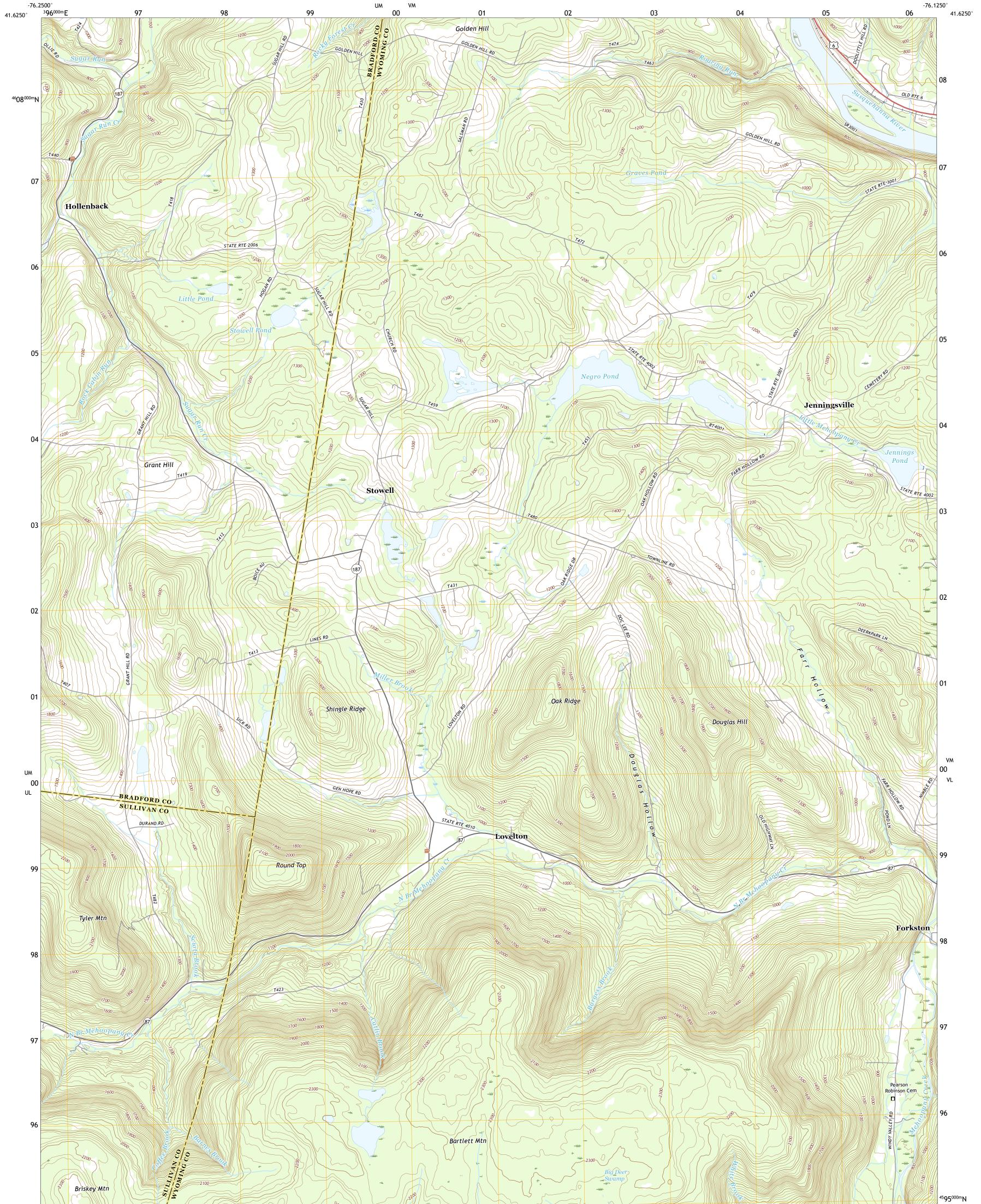
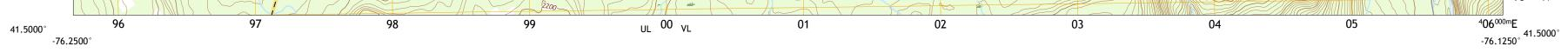




JENNINGSVILLE QUADRANGLE PENNSYLVANIA 7.5-MINUTE SERIES





Produced by the United States Geological Survey North American Datum of 1983 (NAD83) World Geodetic System of 1984 (WGS84). Projection and 1 000-meter grid:Universal Transverse Mercator, Zone 18T This map is not a legal document. Boundaries may be generalized for this map scale. Private lands within government reservations may not be shown. Obtain permission before entering private lands.

 Imagery.......NAIP, May 2017 - December 2017

 Roads......U.S.
 Census
 Bureau, 2016

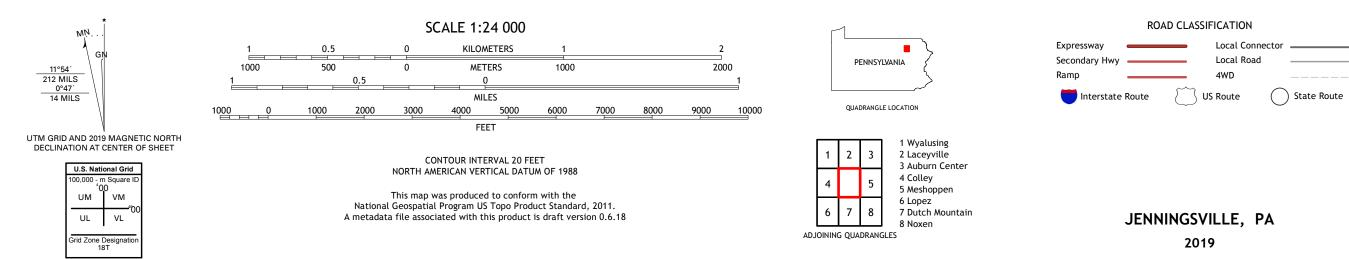
 Names......GNIS, 1979 - 2019

 Hydrography.....National
 Hydrography Dataset, 1899 - 2018

 Contours.....National
 Elevation
 Dataset, 2010

 Boundaries......Multiple
 sources; see
 metadata
 file
 2017 - 2018

 Wetlands......FWS
 National
 Wetlands
 Inventory
 1976



NSN. 7643016324K22535 NGA REF NO. USGSX24K22535