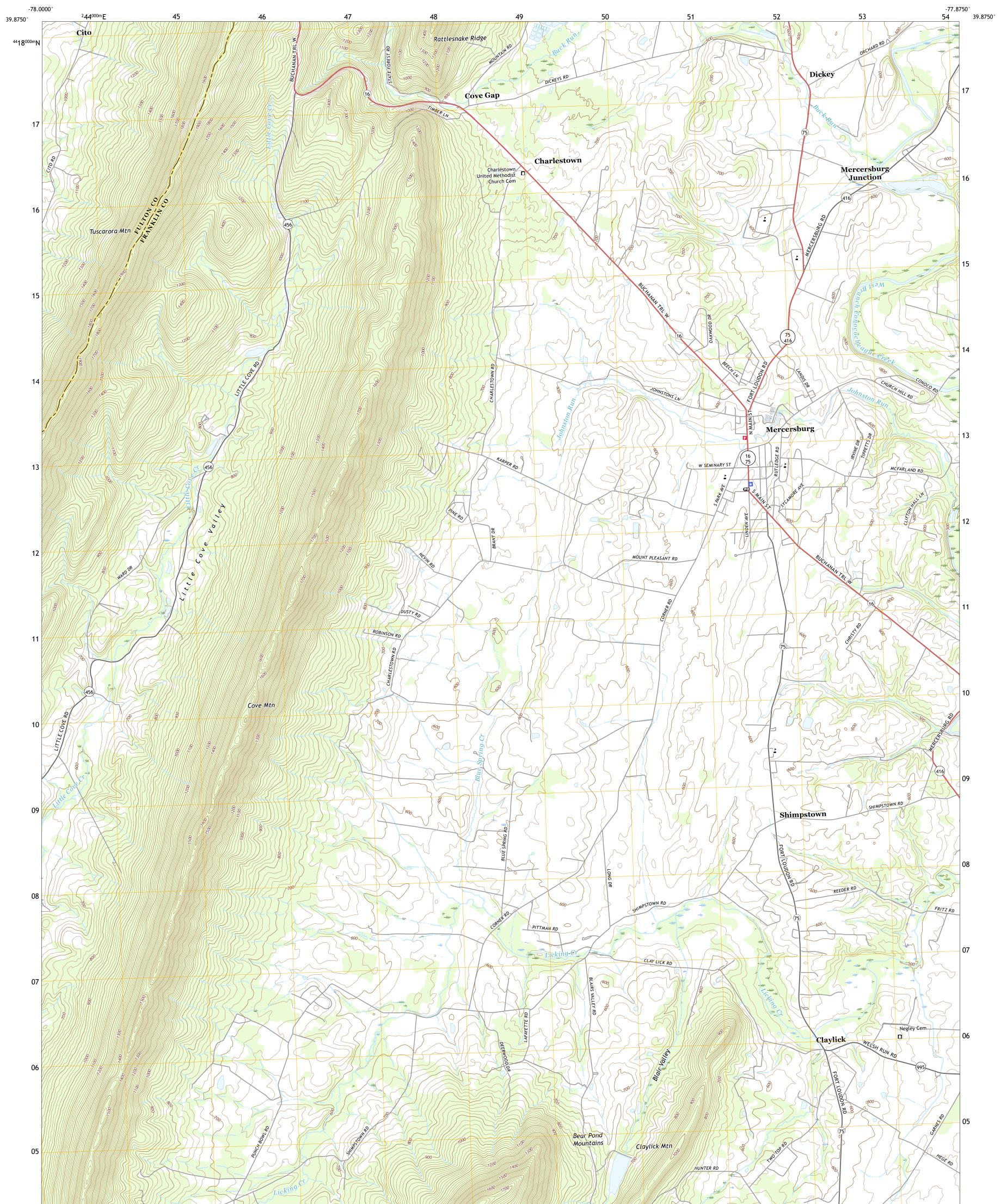






MERCERSBURG QUADRANGLE PENNSYLVANIA 7.5-MINUTE SERIES





Produced by the United States Geological Survey North American Datum of 1983 (NAD83) World Geodetic System of 1984 (WGS84). Projection and 1 000-meter grid:Universal Transverse Mercator, Zone 175\185 This map is not a legal document. Boundaries may be generalized for this map scale. Private lands within government reservations may not be shown. Obtain permission before entering private lands.

Imagery......NAIP, May 2017 - December 2017 Roads.....U.S. Census Bureau, 2016 Names.....GNIS, 1979 - 2019 Hydrography.....National Hydrography Dataset, 1899 - 2019 Contours.....National Elevation Dataset, 2019 Boundaries....Multiple sources; see metadata file 2017 - 2018 Wetlands.....FWS National Wetlands Inventory 1980 - 1982



NSN. 7643016324K28818 NGA REF NO. USGSX24K28818