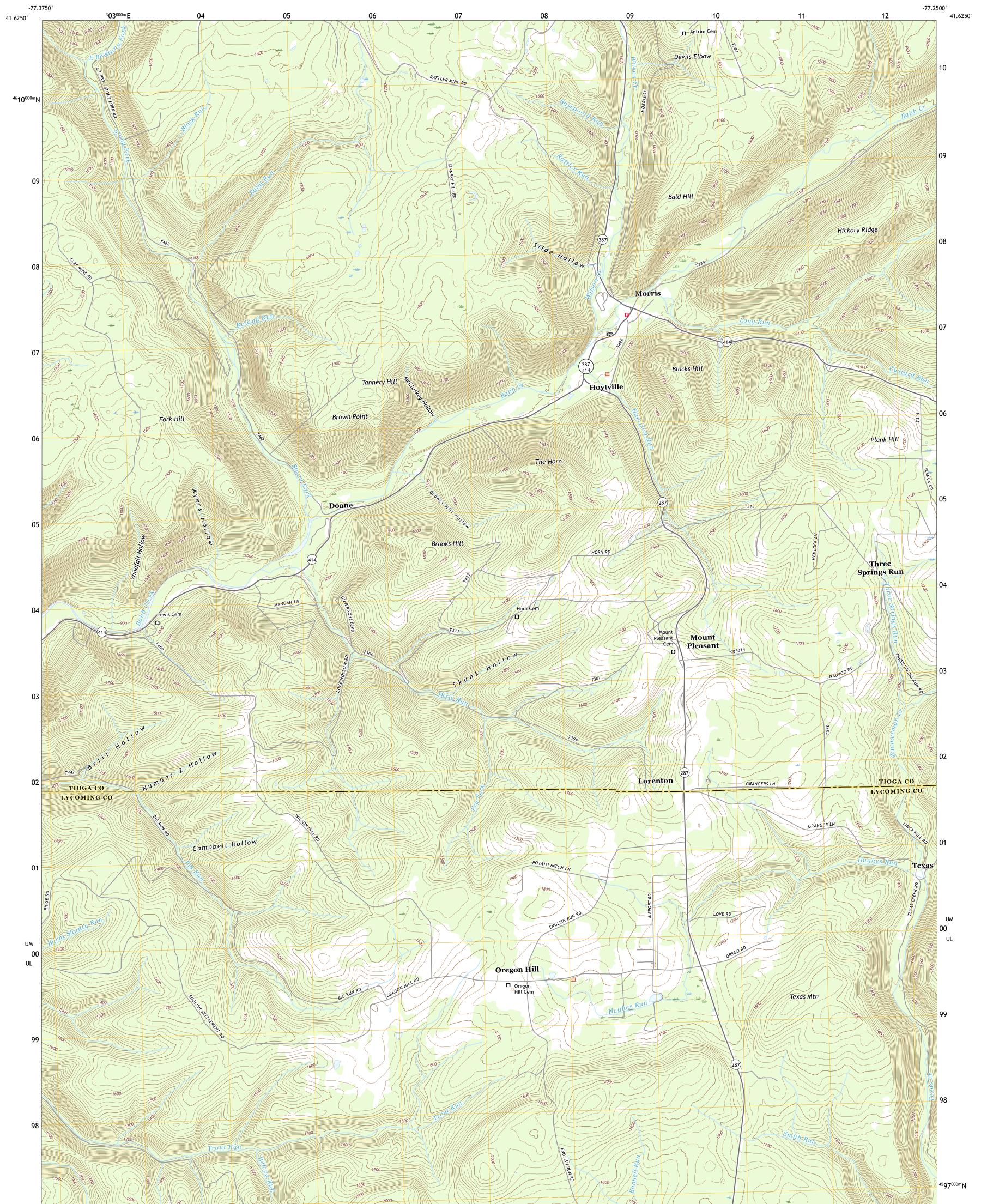
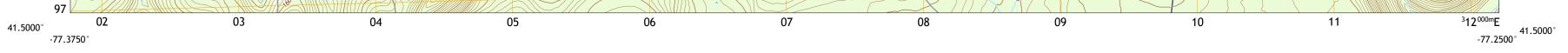


## U.S. DEPARTMENT OF THE INTERIOR U.S. GEOLOGICAL SURVEY



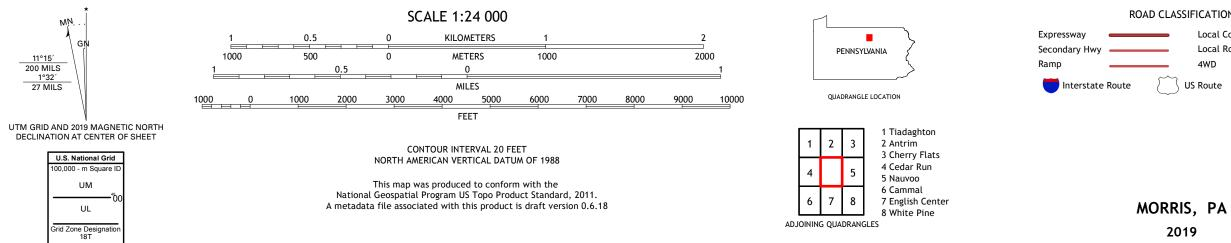
MORRIS QUADRANGLE PENNSYLVANIA 7.5-MINUTE SERIES





Produced by the United States Geological Survey North American Datum of 1983 (NAD83) World Geodetic System of 1984 (WGS84). Projection and 1 000-meter grid:Universal Transverse Mercator, Zone 18T This map is not a legal document. Boundaries may be generalized for this map scale. Private lands within government reservations may not be shown. Obtain permission before entering private lands.

Imagery.... Roads..... Names..... ......NAIP, June 2017 - December 2017 U.S. Census Bureau, 2016 .....GNIS, 1979 - 2019 .....National Hydrography Dataset, 2002 - 2018 .....National Elevation Dataset, 2010 - 2019 ....Multiple sources; see metadata file 2017 - 2018 Hydrography..... Contours.. Boundaries... Inventory 1983 ..FWS National Wetlands Wetlands...



ROAD CLASSIFICATION Local Connector Local Road \_\_\_\_ 4WD US Route State Route