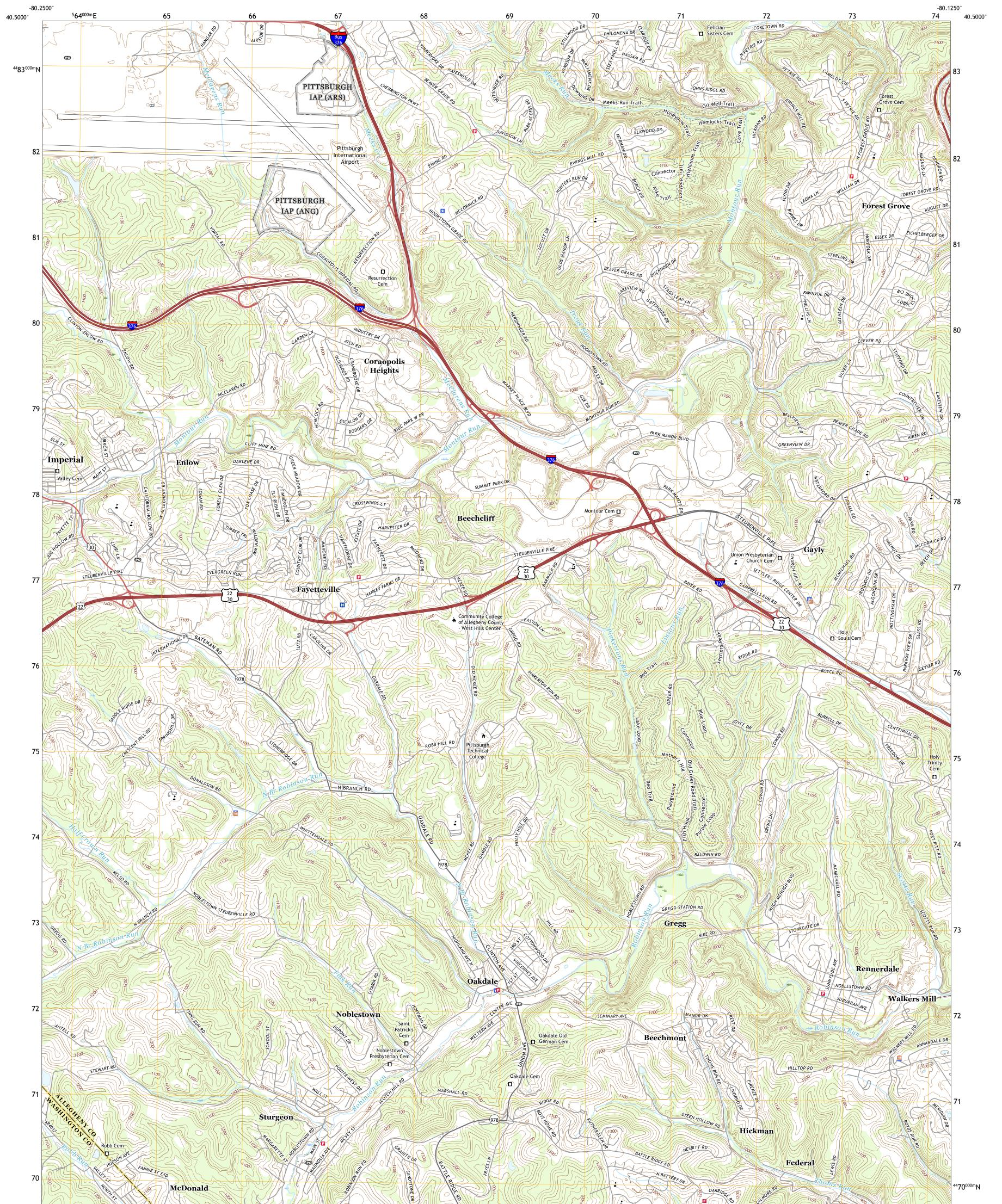
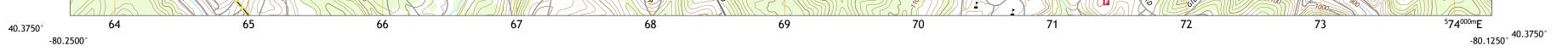


U.S. DEPARTMENT OF THE INTERIOR U.S. GEOLOGICAL SURVEY



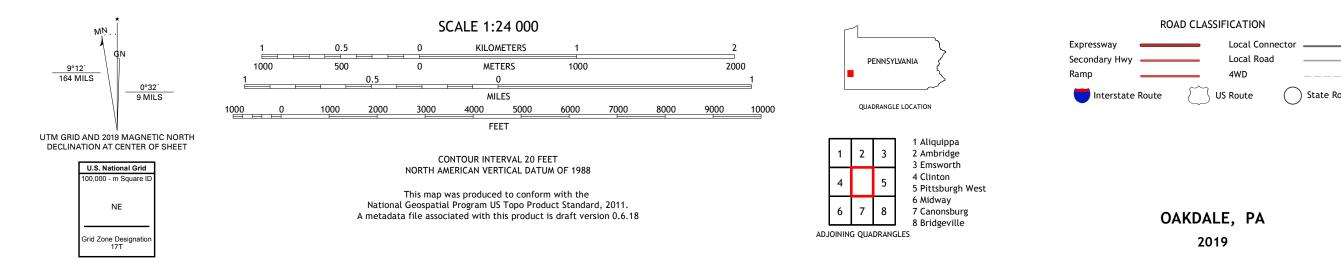
OAKDALE QUADRANGLE PENNSYLVANIA 7.5-MINUTE SERIES





Produced by the United States Geological Survey North American Datum of 1983 (NAD83) World Geodetic System of 1984 (WGS84). Projection and 1 000-meter grid:Universal Transverse Mercator, Zone 17T This map is not a legal document. Boundaries may be generalized for this map scale. Private lands within government reservations may not be shown. Obtain permission before entering private lands.

......NAIP, May 2017 - December 2017 U.S. Census Bureau, 2016GNIS, 1979 - 2019 Imagery... Roads..... Names....National Hydrography Dataset, 2002 - 2019National Elevation Dataset, 2010Multiple sources; see metadata file 2017 - 2018 Hydrography..... Contours.. Boundaries... 1982 Wetlands... ..FWS National Wetlands Inventory



NSN. 7643016391696 NGA REF NO. USGSX24K32769

State Route