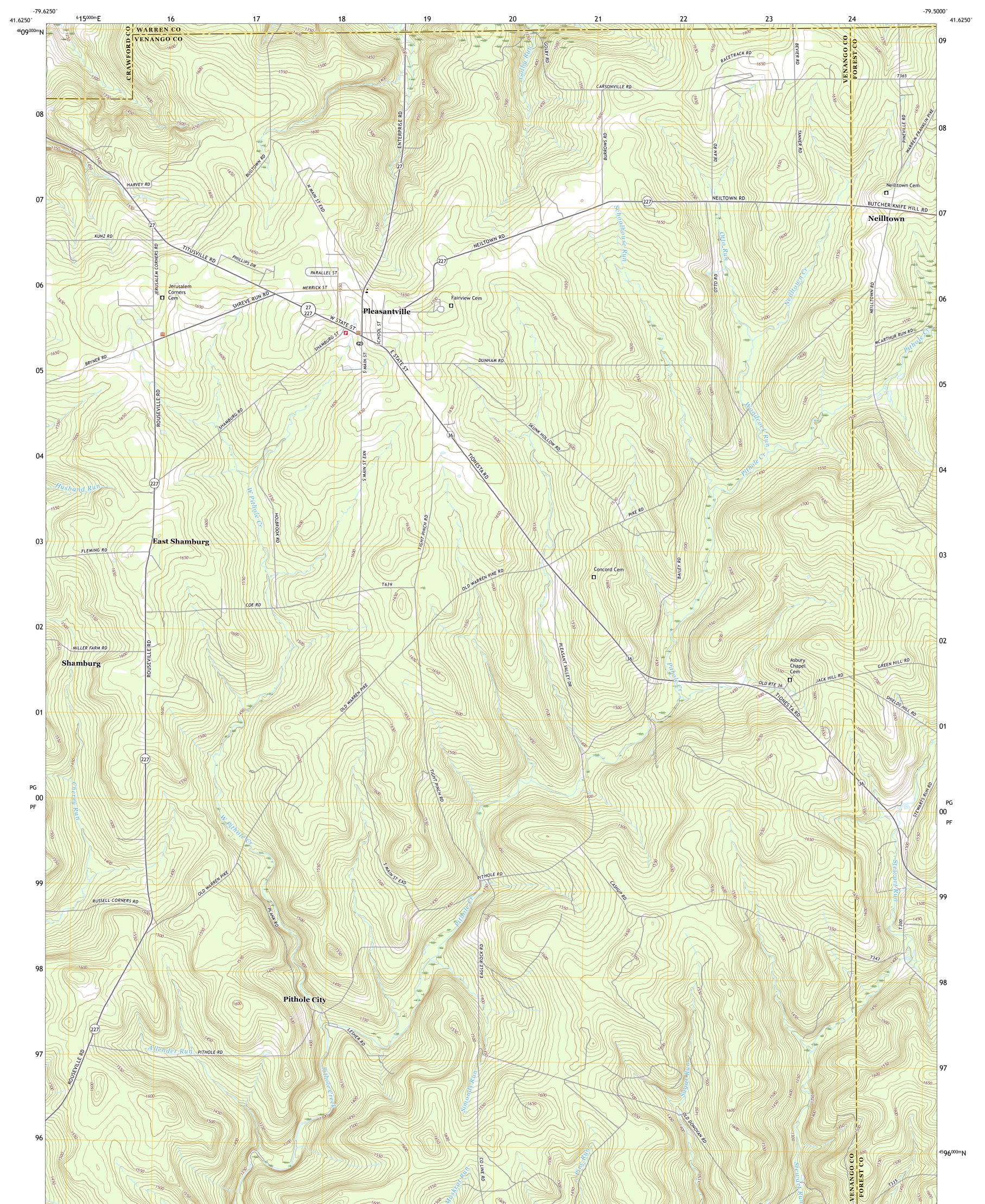
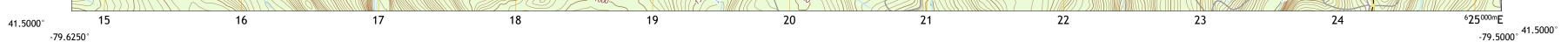


PLEASANTVILLE QUADRANGLE PENNSYLVANIA 7.5-MINUTE SERIES

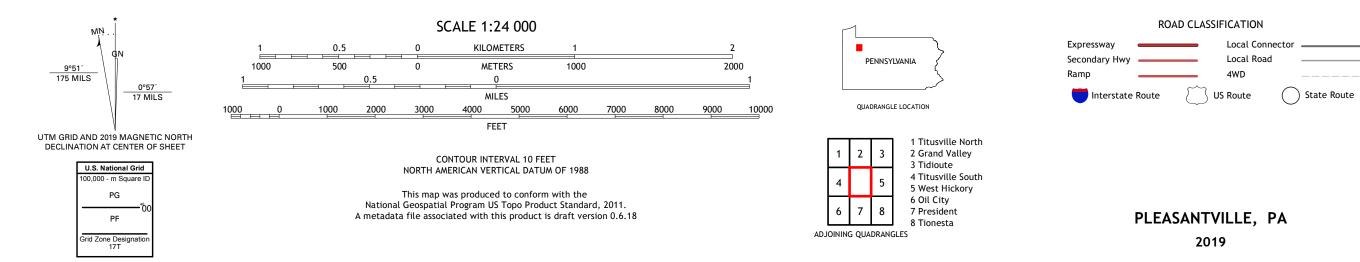




Produced by the United States Geological Survey North American Datum of 1983 (NAD83) World Geodetic System of 1984 (WGS84). Projection and 1 000-meter grid:Universal Transverse Mercator, Zone 17T This map is not a legal document. Boundaries may be generalized for this map scale. Private lands within government reservations may not be shown. Obtain permission before entering private lands.

Science for a changing world

U.S. DEPARTMENT OF THE INTERIOR U.S. GEOLOGICAL SURVEY



## NSN. 7 6 4 3 0 1 6 3 9 1 7 2 7 NGA REF NO. US GSX24 K 3 5 6 7 5