



Wetlands


Produced by the United States Geological Survey

North American Datum of 1983 (NAD83) World Geodetic System of 1984 (WGS84). Projection and

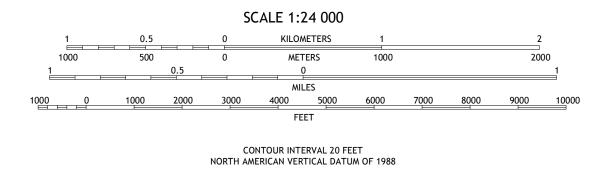
1 000-meter grid:Universal Transverse Mercator, Zone 18T

This map is not a legal document. Boundaries may be

Wetlands...

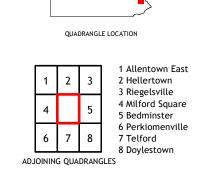


Grid Zone Designati 18T



This map was produced to conform with the National Geospatial Program US Topo Product Standard, 2011.

A metadata file associated with this product is draft version 0.6.18



PENNSYLVANIA

ROAD CLASSIFICATION

US Route

Secondary Hwy

Interstate Route

Ramp

Local Connector \_\_\_\_\_

State Route

Local Road

4WD