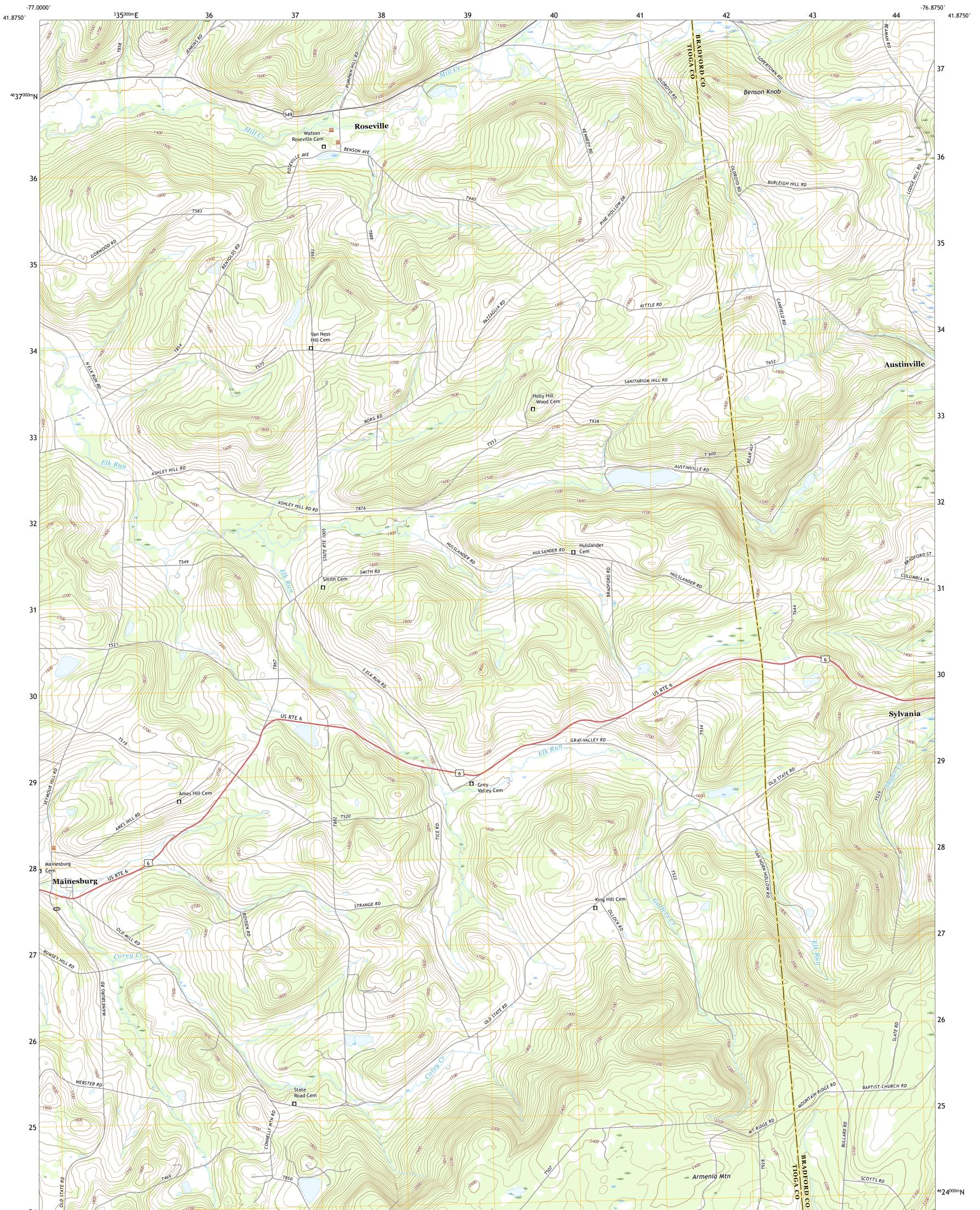
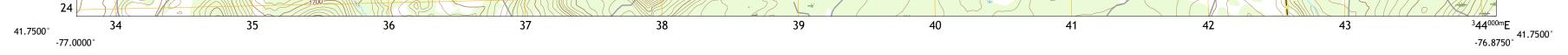




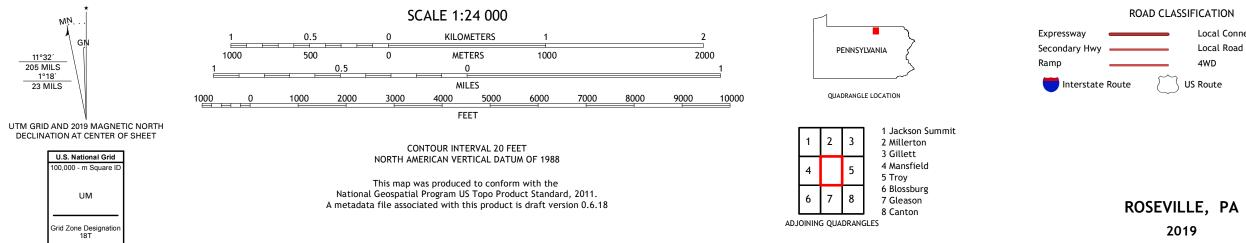
ROSEVILLE QUADRANGLE PENNSYLVANIA 7.5-MINUTE SERIES





Produced by the United States Geological Survey North American Datum of 1983 (NAD83) World Geodetic System of 1984 (WGS84). Projection and 1 000-meter grid:Universal Transverse Mercator, Zone 18T This map is not a legal document. Boundaries may be generalized for this map scale. Private lands within government reservations may not be shown. Obtain permission before entering private lands.

Imagery......NAIP, June 2017 - December 2017Roads......NAIP, June 2017 - December 2017Roads......National SurgaphyHydrography......National Hydrography Dataset, 2002 - 2018Contours.....National Elevation Dataset, 2010Boundaries.....Multiple sources; see metadata file 2017 - 2018Wetlands.....FWS National Wetlands Inventory 1977 - 1981



AD CLASSIFICATION

Local Connector
Local Road
4WD
US Route
State Route