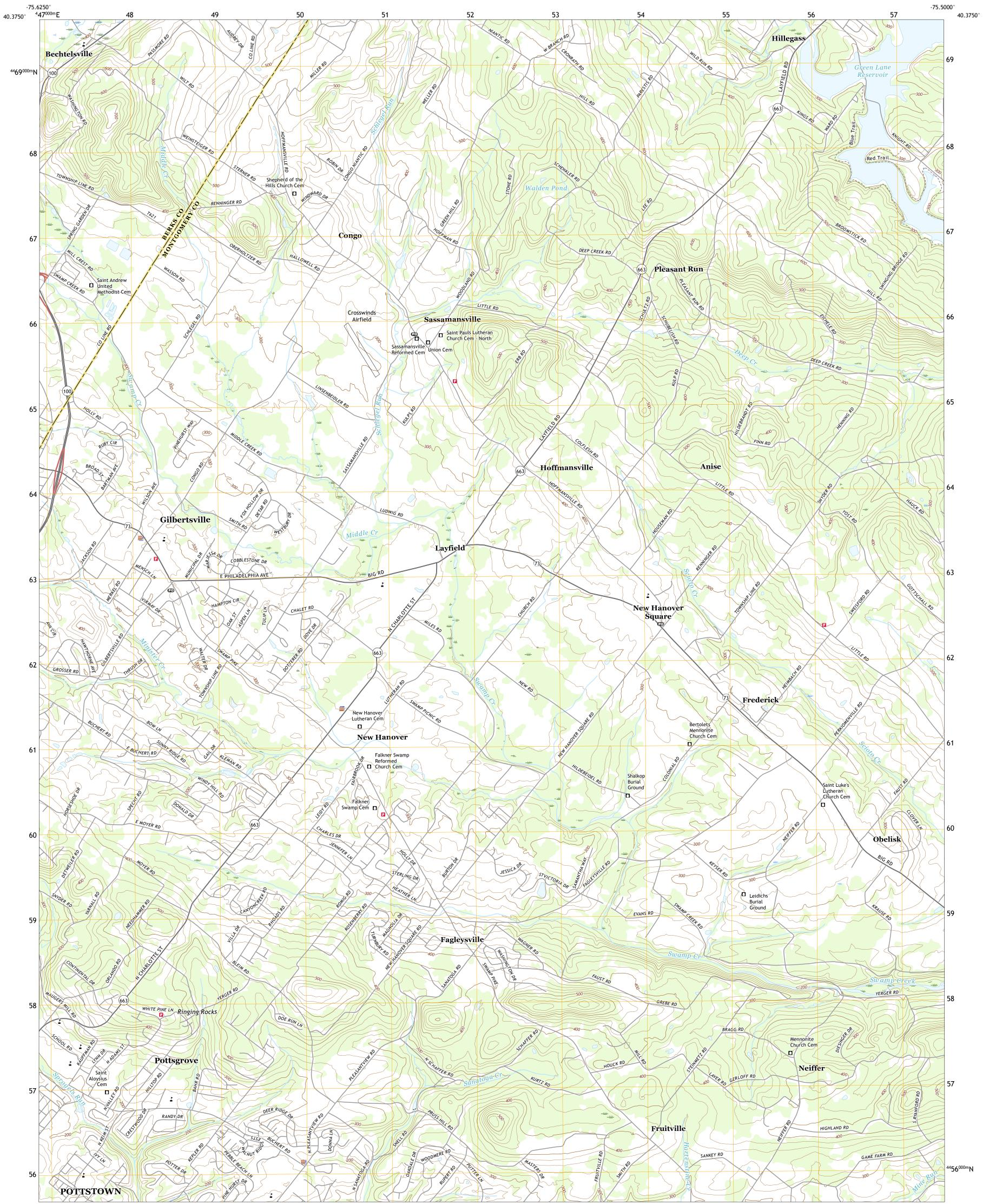
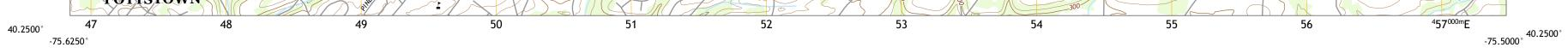


U.S. DEPARTMENT OF THE INTERIOR U.S. GEOLOGICAL SURVEY



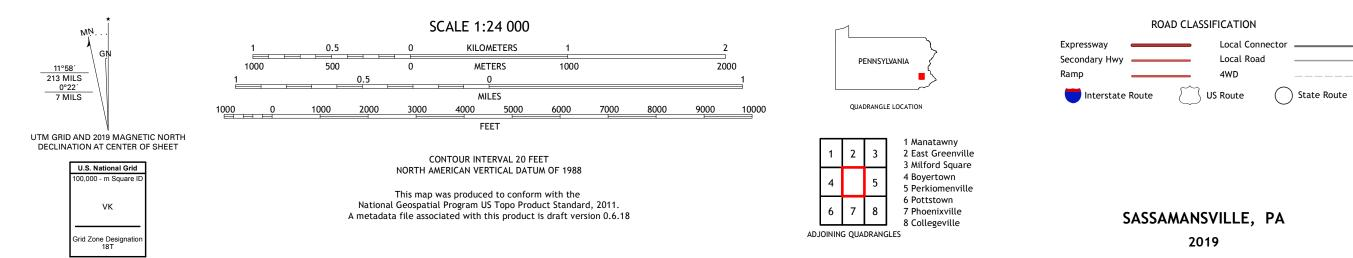
SASSAMANSVILLE QUADRANGLE PENNSYLVANIA 7.5-MINUTE SERIES





Produced by the United States Geological Survey North American Datum of 1983 (NAD83) World Geodetic System of 1984 (WGS84). Projection and 1 000-meter grid:Universal Transverse Mercator, Zone 18T This map is not a legal document. Boundaries may be generalized for this map scale. Private lands within government reservations may not be shown. Obtain permission before entering private lands.

Imagery......NAIP, June 2017 - December 2017Roads......U.S.CensusBureau,2016Names......GNIS, 1979 - 2019Hydrography.....National Hydrography Dataset,2001 - 2018Contours.....National Elevation Dataset,2011 - 2017Boundaries.....Multiple sources; seemetadatafileWetlands.....FWSNationalWetlandsInventory1982



NSN. 76430163X24K40012