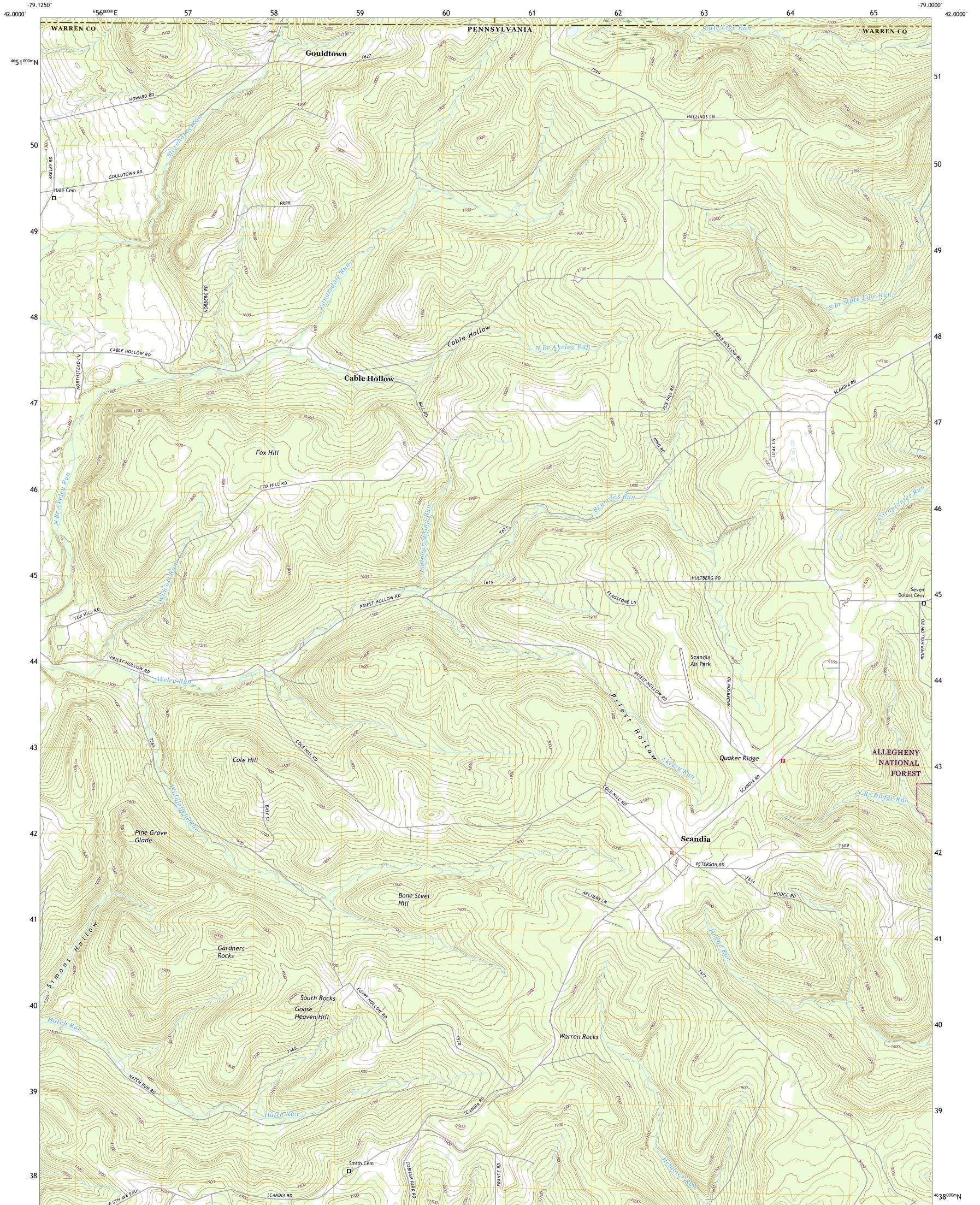


The National Map US Topo

ULS STORES

SCANDIA QUADRANGLE PENNSYLVANIA - NEW YORK 7.5-MINUTE SERIES






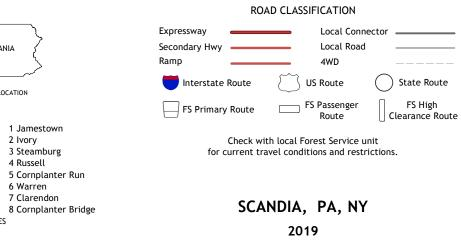
Produced by the United States Geological Survey North American Datum of 1983 (NAD83) World Geodetic System of 1984 (WGS84). Projection and 1 000-meter grid:Universal Transverse Mercator, Zone 17T This map is not a legal document. Boundaries may be generalized for this map scale. Private lands within government reservations may not be shown. Obtain permission before entering private lands.

.....NAIP, June 2017 - December 2017 Imagery... Roads..... ....FWS National Wetlands Inventory 1977 - 1981 Wetlands.....

MN.

10°15′ 182 MILS





## NSN. 7 6 4 3 0 1 6 3 9 1 7 9 7 NGA REF NO. US GS X 2 4 K 4 0 1 4 5