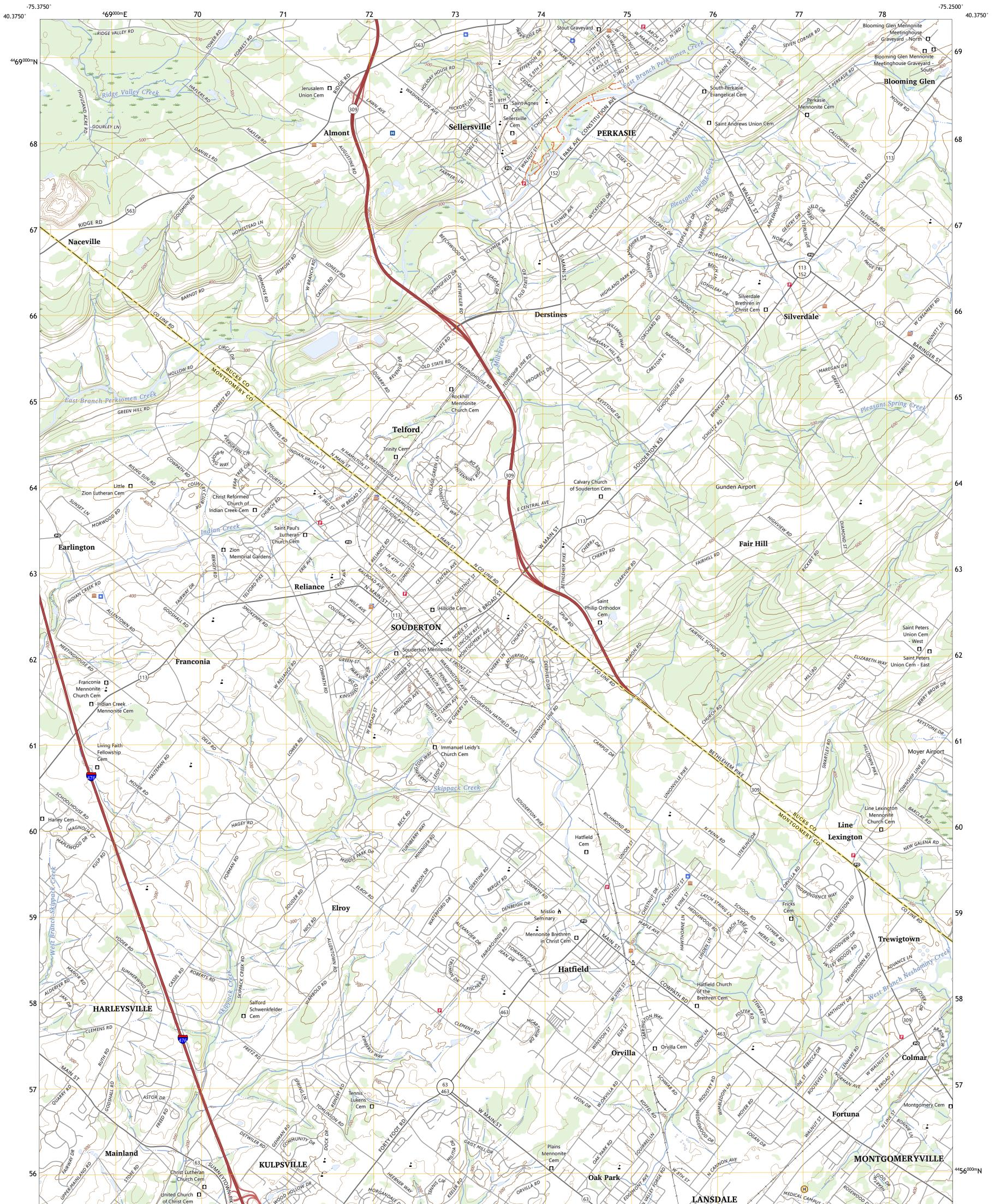


U.S. DEPARTMENT OF THE INTERIOR U.S. GEOLOGICAL SURVEY




TELFORD QUADRANGLE PENNSYLVANIA 7.5-MINUTE SERIES





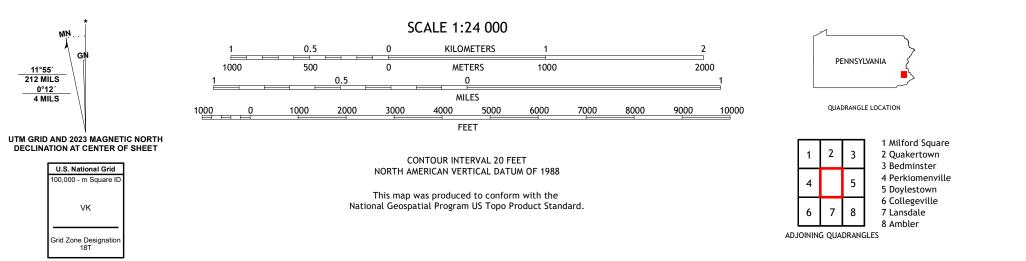
Produced by the United States Geological Survey North American Datum of 1983 (NAD83) World Geodetic System of 1984 (WGS84). Projection and 1 000-meter grid: Universal Transverse Mercator, Zone 18T This map is not a legal document. Boundaries may be generalized for this map scale. Private lands within government reservations may not be shown. Obtain permission before entering private lands.



MŅ.

11°55´ 212 MILS

0°12′ 4 MILS





TELFORD, PA

2023

