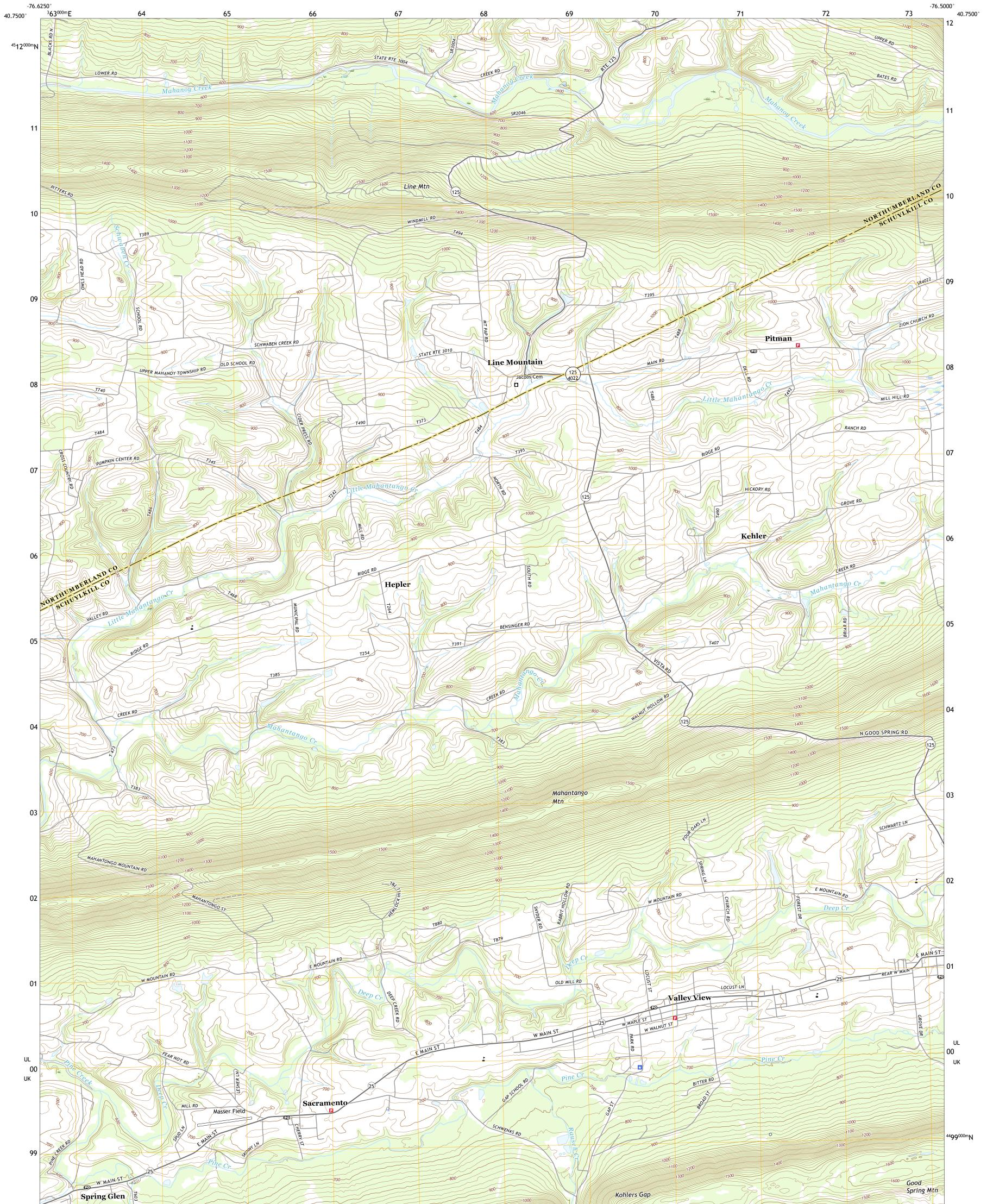





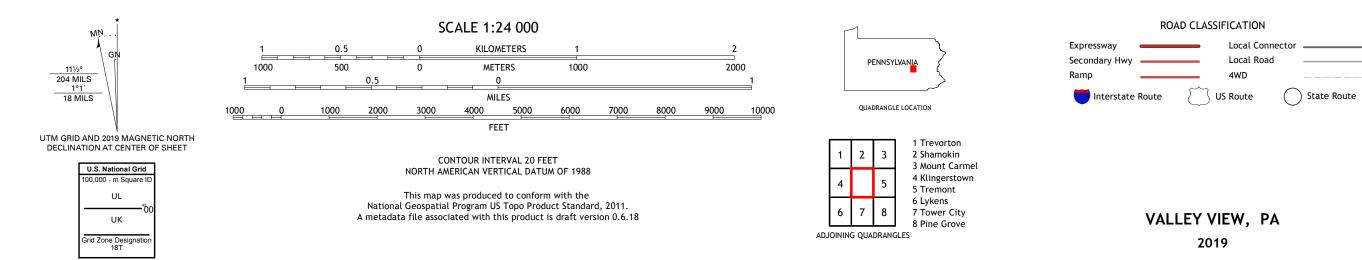
VALLEY VIEW QUADRANGLE PENNSYLVANIA 7.5-MINUTE SERIES





Produced by the United States Geological Survey North American Datum of 1983 (NAD83) World Geodetic System of 1984 (WGS84). Projection and 1 000-meter grid:Universal Transverse Mercator, Zone 18T This map is not a legal document. Boundaries may be generalized for this map scale. Private lands within government reservations may not be shown. Obtain permission before entering private lands.

Imagery......NAIP, May 2017 - December 2017Roads......U.S.CensusNames......GNIS, 1979 - 2019Hydrography.....National Hydrography Dataset, 2002 - 2018Contours.....National ElevationBoundaries.....Multiple sources; seeWetlands.....FWSNationalWetlandsInventory1983



NSN. 7 6 4 3 0 1 6 3 9 1 9 0 4 NGA REF NO. US GSX24 K 4 6 5 8 9