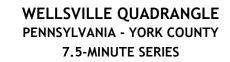
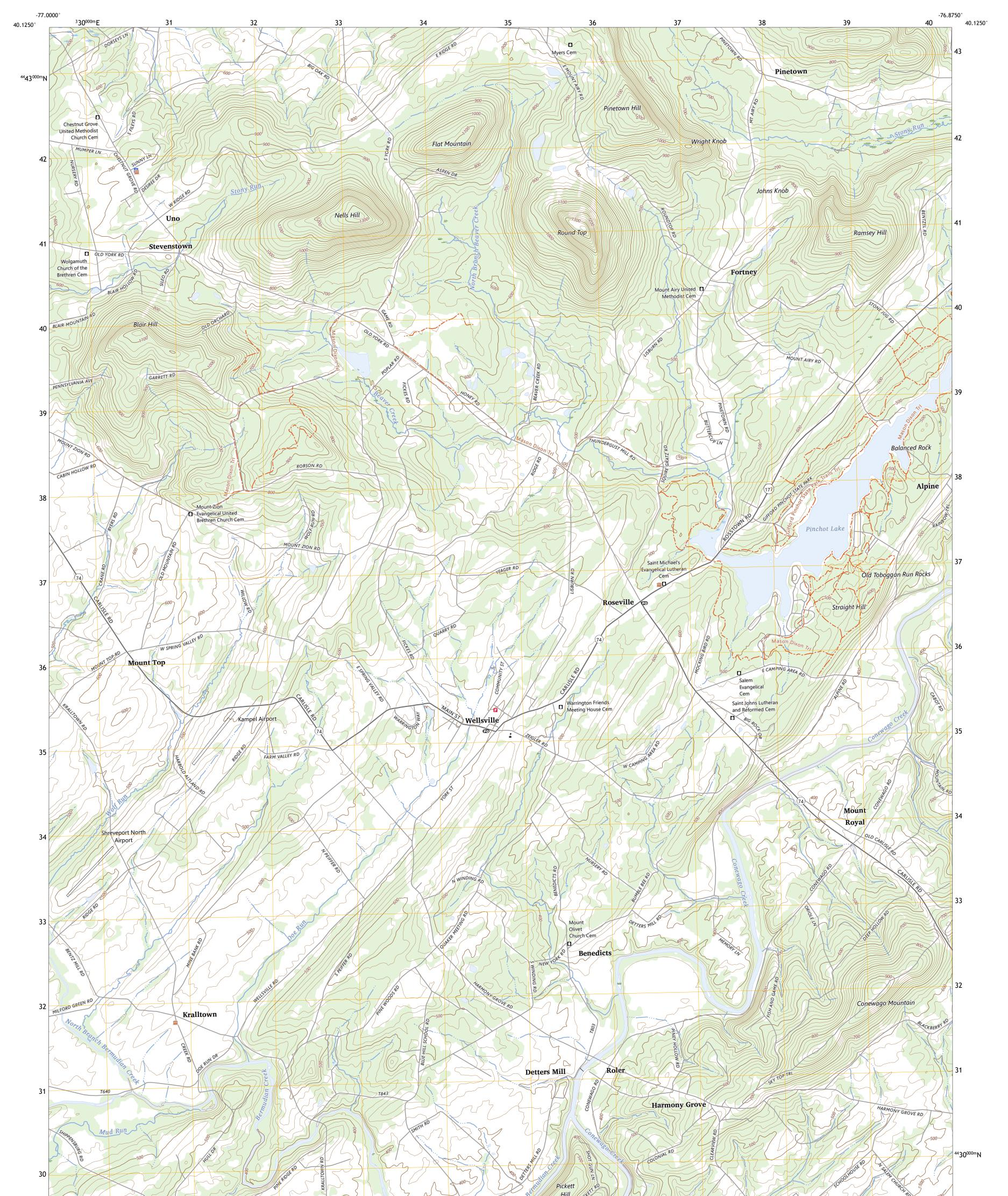


## U.S. DEPARTMENT OF THE INTERIOR U.S. GEOLOGICAL SURVEY

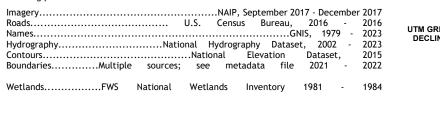






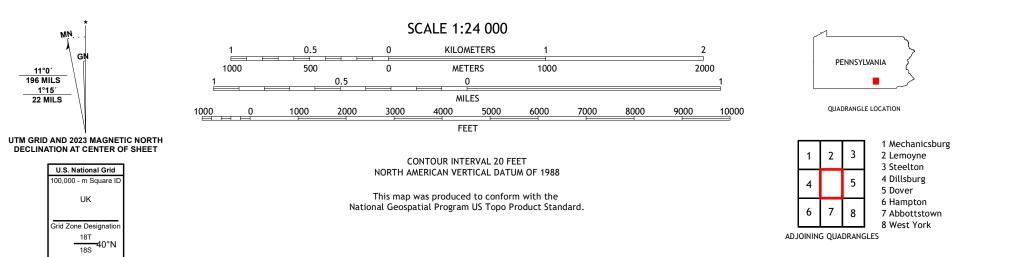


Produced by the United States Geological Survey North American Datum of 1983 (NAD83) World Geodetic System of 1984 (WGS84). Projection and 1 000-meter grid: Universal Transverse Mercator, Zone 18T\18S This map is not a legal document. Boundaries may be generalized for this map scale. Private lands within government reservations may not be shown. Obtain permission before entering private lands.



11°0′ 196 MILS

1°15′ 22 MILS



ROAD CLASSIFICATION Expressway Local Connector Local Road Secondary Hwy 🗕 \_\_\_\_\_ \_\_\_\_ Ramp 4WD \_\_\_\_\_ US Route State Route lnterstate Route

WELLSVILLE, PA

2023