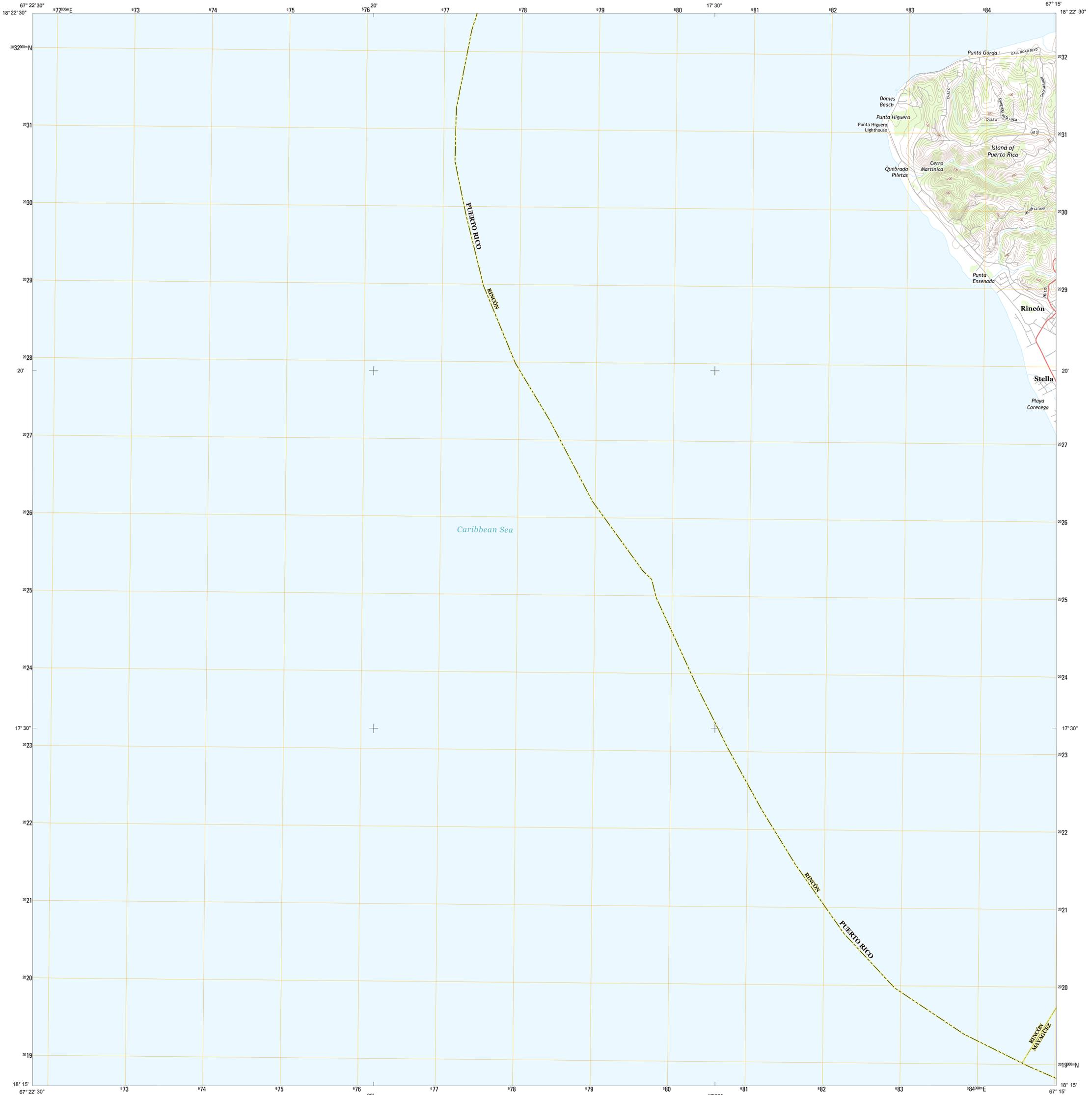




U.S. DEPARTMENT OF THE INTERIOR
U. S. GEOLOGICAL SURVEY

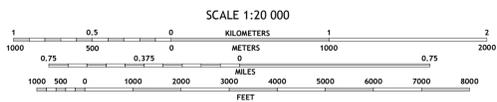



RINCÓN OE W QUADRANGLE
PUERTO RICO
7.5-MINUTE SERIES



Produced by the United States Geological Survey
North American Datum of 1983 (NAD83)
World Geodetic System of 1984 (WGS84). Projection and
1 000-meter grid: Universal Transverse Mercator, Zone 19Q

Imagery: U.S. Army Corps of Engineers, 2011
Roads: ©2006-2012 TomTom
Names: ©GNSS, 2013
Hydrography: National Hydrography Dataset, 2011
Contours: National Elevation Dataset, 2010
Boundaries: Census, BWC, IBC, USGS, 1972 - 2012
Public Land Survey System: BLM, 2006 - 2008



CONTOUR INTERVAL 30 FEET
DATUM IS LOCAL MEAN SEA LEVEL
This map was produced to conform with the
National Geospatial Program US Topo Product Standard, 2011.
A metadata file associated with this product is draft version 0.6.13



1	2	3
4	5	6
7	8	

ADJOINING QUADRANGLES

- 1 Isla Desecheo
- 2 Aguadilla
- 3 Rincón
- 4
- 5 Rincón
- 6
- 7
- 8 Mayaguez

ROAD CLASSIFICATION	
Expressway	Local Connector
Secondary Hwy	Local Road
Ham	4WD
Interstate Route	US Route
	State Route

RINCÓN OE W, PR
2013



NSN 7540-01-000-0000
NSA REF NO. USGS XZ 0676167