



1 000-meter grid:Universal Transverse Mercator, Zone 19T This map is not a legal document. Boundaries may be generalized for this map scale. Private lands within government reservations may not be shown. Obtain permission before entering private lands. Imagery... Roads..... ...NAIP, July 2016 - September 2016 U.S. Census Bureau, 2016GNIS, 1976 - 2018 Names....National Hydrography Dataset, 2004National Elevation Dataset, 2012Multiple sources; see metadata file 2016 - 2017 Hydrography.....


..FWS National Wetlands Inventory 2008 - 2010

North American Datum of 1983 (NAD83)

Boundaries...

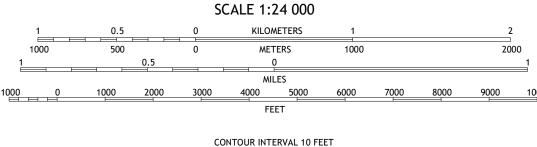
Wetlands...

World Geodetic System of 1984 (WGS84). Projection and



BG

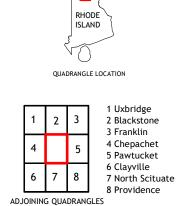
Grid Zone Designati 19T



NORTH AMERICAN VERTICAL DATUM OF 1988

This map was produced to conform with the

National Geospatial Program US Topo Product Standard.



Secondary Hwy

Interstate Route

Ramp

Local Connector ——

State Route

Local Road

4WD

US Route