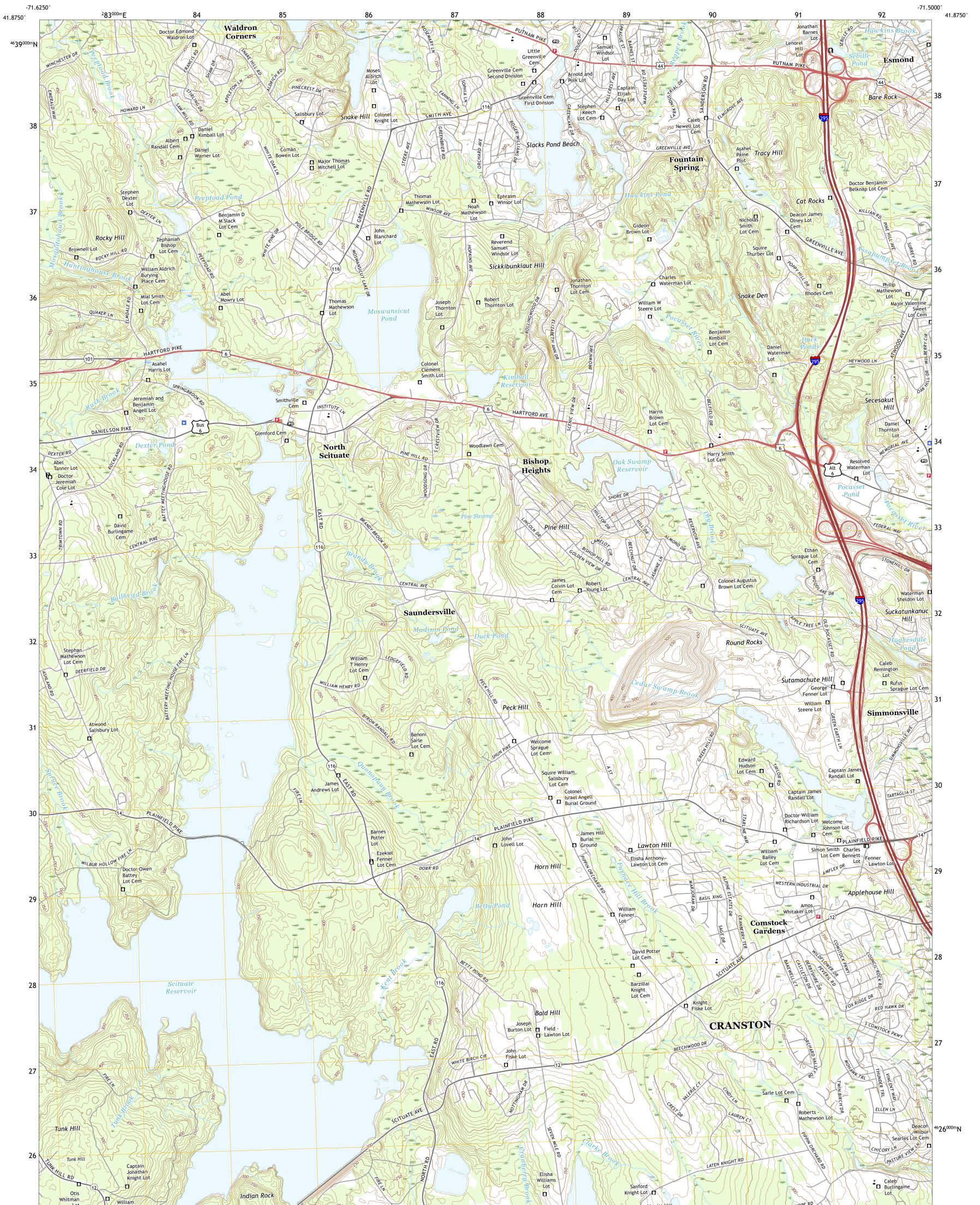
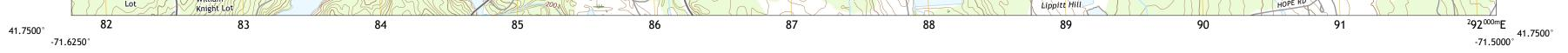
Science for a changing world

U.S. DEPARTMENT OF THE INTERIOR **U.S. GEOLOGICAL SURVEY**



NORTH SCITUATE QUADRANGLE RHODE ISLAND - PROVIDENCE COUNTY 7.5-MINUTE SERIES





Produced by the United States Geological Survey North American Datum of 1983 (NAD83) World Geodetic System of 1984 (WGS84). Projection and 1 000-meter grid:Universal Transverse Mercator, Zone 19T This map is not a legal document. Boundaries may be generalized for this map scale. Private lands within government reservations may not be shown. Obtain permission before entering private lands.

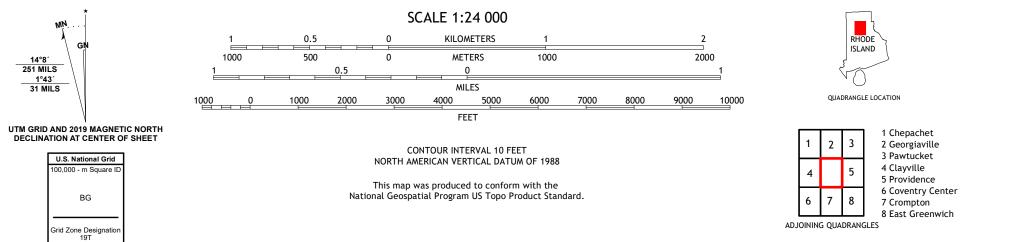
Imagery... Roads..... ...NAIP, July 2016 - September 2016 U.S. Census Bureau, 2016GNIS, 1976 - 2018 Names....National Hydrography Dataset, 2004 - 2017National Elevation Dataset, 2012Multiple sources; see metadata file 2016 - 2017 Hydrography..... Contours.. Boundaries... Wetlands... ..FWS National Wetlands Inventory 2010

14°8′ 251 MILS

1°43′ 31 MILS

0,000 - m Squa

BG





NORTH SCITUATE, RI

2021

NSN. 7 6 4 3 0 1 6 3 9 2 0 8 0 NGA REF NO. US GS X 2 4 K 3 2 4 6 4