




This map is not a legal document. Boundaries may be generalized for this map scale. Private lands within government reservations may not be shown. Obtain permission before entering private lands. Imagery.... Roads..... Names..... Hydrography..... Contours.... Boundaries....

..FWS National Wetlands Inventory 1981 - 1994

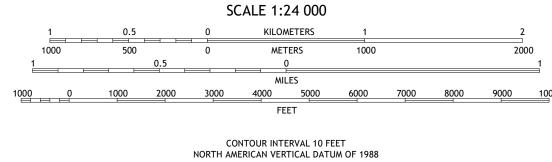
Produced by the United States Geological Survey

North American Datum of 1983 (NAD83) World Geodetic System of 1984 (WGS84). Projection and 1 000-meter grid:Universal Transverse Mercator, Zone 17S

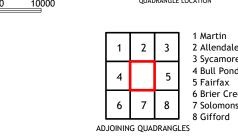
Wetlands....




Grid Zone Designation 17S



This map was produced to conform with the National Geospatial Program US Topo Product Standard, 2011. A metadata file associated with this product is draft version 0.6.18





SOUTH CAROLINA



2020

ROAD CLASSIFICATION

US Route

Secondary Hwy -

Interstate Route

Ramp

Local Connector ————

State Route

Local Road

4WD