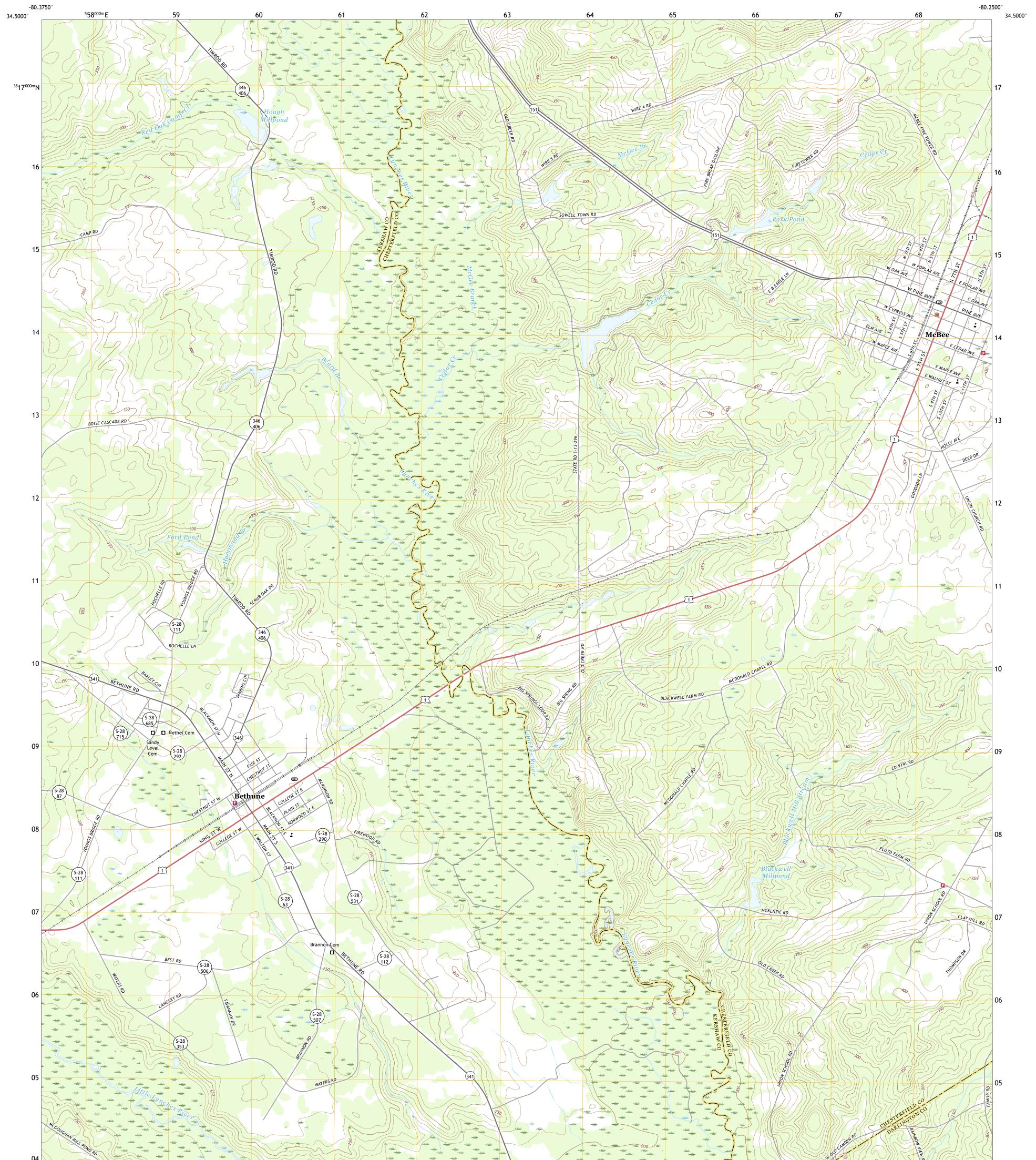



U.S. DEPARTMENT OF THE INTERIOR U.S. GEOLOGICAL SURVEY



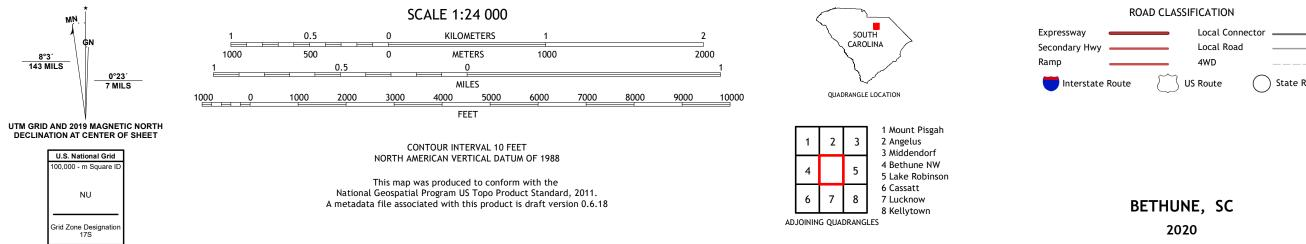
BETHUNE QUADRANGLE SOUTH CAROLINA 7.5-MINUTE SERIES





Produced by the United States Geological Survey North American Datum of 1983 (NAD83) World Geodetic System of 1984 (WGS84). Projection and 1 000-meter grid:Universal Transverse Mercator, Zone 17S This map is not a legal document. Boundaries may be generalized for this map scale. Private lands within government reservations may not be shown. Obtain permission before entering private lands.

.....NAIP, September 2017 - December 2017 U.S. Census Bureau, 2017GNIS, 1980 - 2020National Hydrography Dataset, 2006 - 2018National Elevation Dataset, 2009 - 2012Multiple sources; see metadata file 2018 - 2019 Imagery.... Roads..... Names..... Hydrography..... Contours.... Boundaries... Wetlands... ..FWS National Wetlands Inventory 1989 - 1994



NSN. 7 6 4 3 0 1 6 3 9 2 1 2 0 NGA REF NO. US GS X 2 4 K 3 5 5 1

State Route