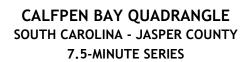
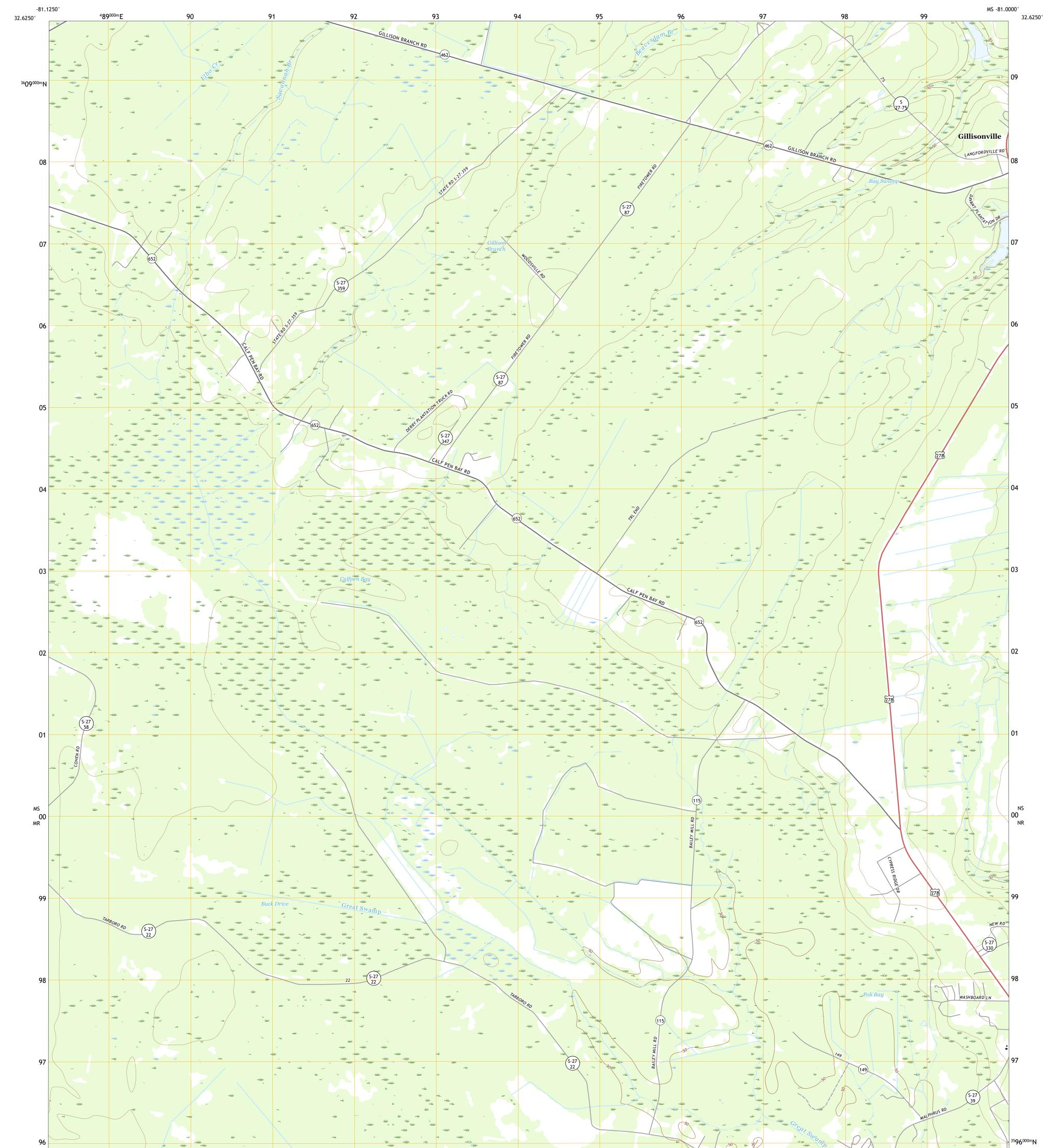


U.S. DEPARTMENT OF THE INTERIOR U.S. GEOLOGICAL SURVEY



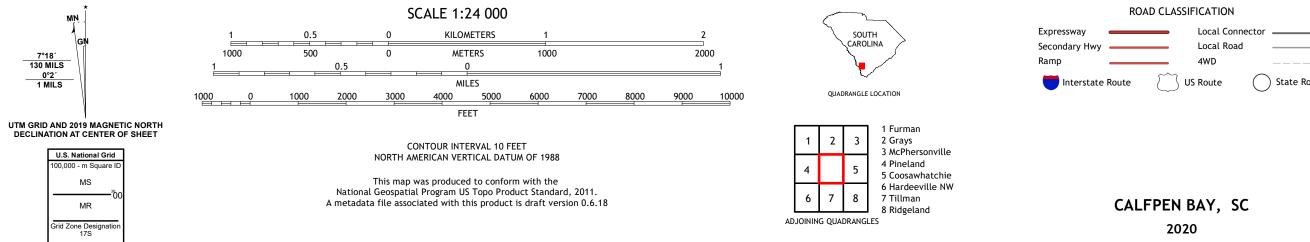






Produced by the United States Geological Survey North American Datum of 1983 (NAD83) World Geodetic System of 1984 (WGS84). Projection and 1 000-meter grid:Universal Transverse Mercator, Zone 17S This map is not a legal document. Boundaries may be generalized for this map scale. Private lands within government reservations may not be shown. Obtain permission before entering private lands.

.....NAIP, September 2017 - December 2017 U.S. Census Bureau, 2017GNIS, 1980National Hydrography Dataset, 1899 - 2018National Elevation Dataset, 2011Multiple sources; see metadata file 2018 - 2019 Imagery.... Roads..... Names..... Hydrography..... Contours.....Boundaries.....Mu 2006 Wetlands... ..FWS National Wetlands Inventory



NSN. 7 6 4 3 0 1 6 3 9 2 1 4 8 NGA REF NO. US GS X 2 4 K 6 7 2 5

State Route