


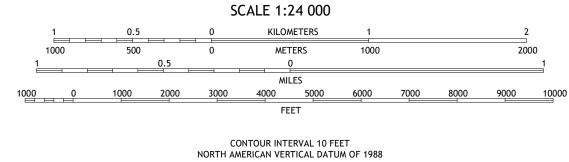
..FWS National Wetlands Inventory 1989 - 1990

Produced by the United States Geological Survey

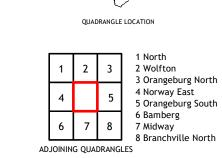


NT

NS Grid Zone Designa 17S



This map was produced to conform with the National Geospatial Program US Topo Product Standard, 2011. A metadata file associated with this product is draft version 0.6.18



Secondary Hwy -

Interstate Route

Ramp