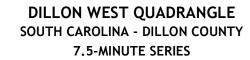
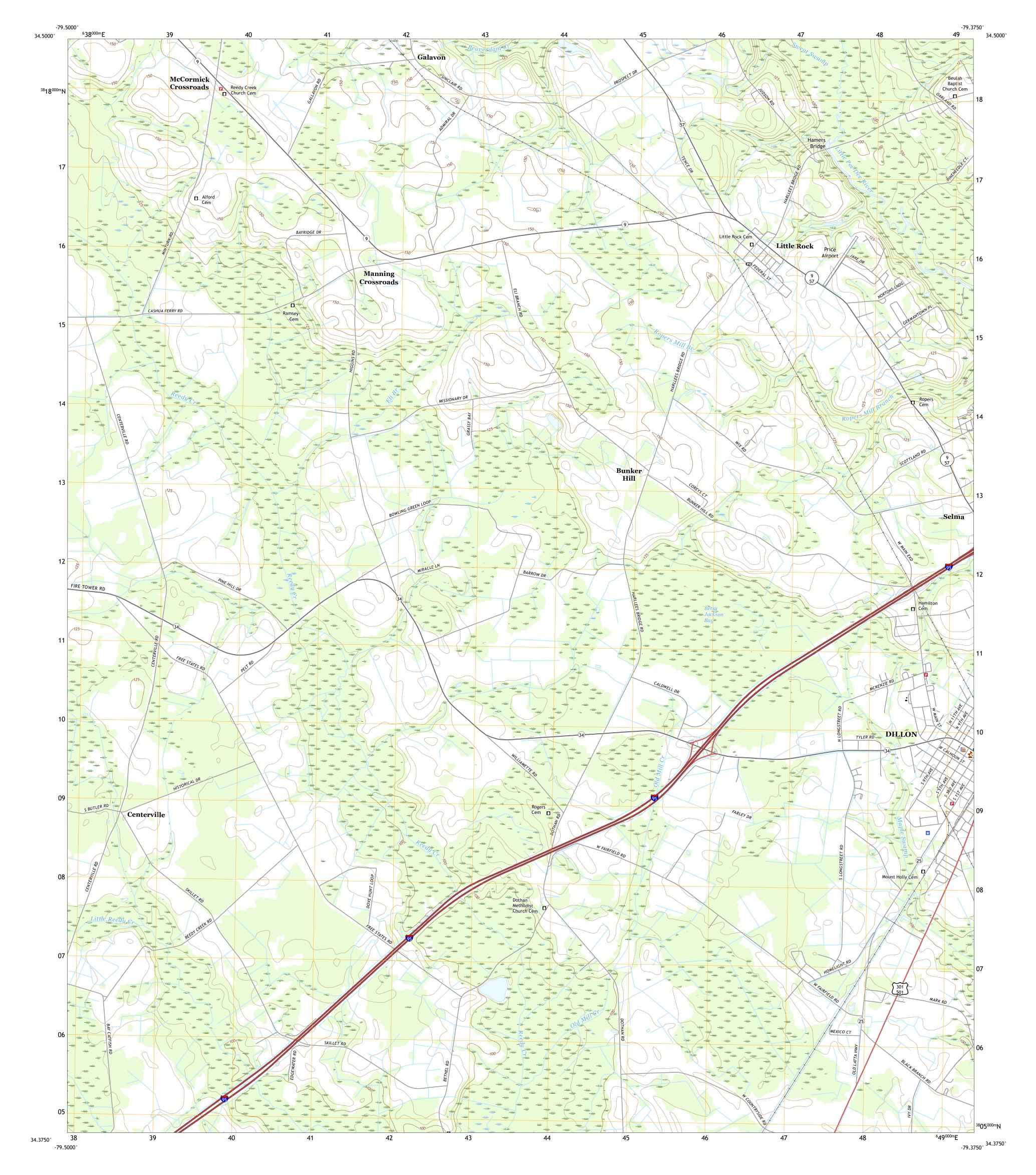


U.S. DEPARTMENT OF THE INTERIOR U.S. GEOLOGICAL SURVEY

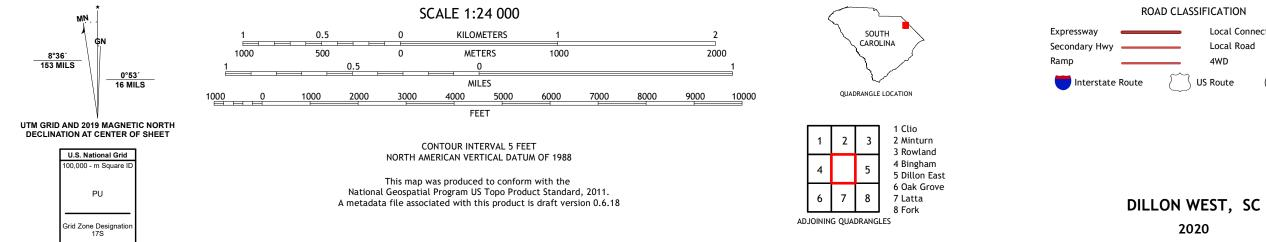






Produced by the United States Geological Survey North American Datum of 1983 (NAD83) World Geodetic System of 1984 (WGS84). Projection and 1 000-meter grid:Universal Transverse Mercator, Zone 175 This map is not a legal document. Boundaries may be generalized for this map scale. Private lands within government reservations may not be shown. Obtain permission before entering private lands.

.....NAIP, September 2017 - December 2017 U.S. Census Bureau, 2017GNIS, 1980 - 2020National Hydrography Dataset, 1899 - 2018National Elevation Dataset, 2009Multiple sources; see metadata file 2018 - 2019 Imagery.... Roads..... Names..... Hydrography..... Contours.... Boundaries... National 1994 ..FWS Wetlands... Wetlands Inventory



NSN. 7643016324K12287

Local Connector

State Route

Local Road

4WD