

80°37'30" **Produced by the United States Geological Survey** North American Datum of 1983 (NAD83) World Geodetic System of 1984 (WGS84). Projection and 1 000-meter grid: Universal Transverse Mercator, Zone 175 10 000-foot ticks: South Carolina Coordinate System of 1983

MN

UTM GRID AND 2017 MAGNETIC NORTH DECLINATION AT CENTER OF SHEET

U.S. National Grid

100,000-m Square ID

NT

Grid Zone Designation 17S


0° 14' 4 MILS

7° 36′ 135 MILS

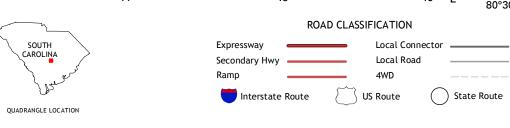
This map is not a legal document. Boundaries may be generalized for this map scale. Private lands within government reservations may not be shown. Obtain permission before entering private lands.


Imagery	NAI	P, July	2015
Roads	U.S. Census Burea	u, 2015 -	2016
Names		GNIS,	2016
Hydrography	National Hydrography	Dataset,	2015
Contours	National Elevation	Dataset,	2017
Boundaries	Multiple sources; see metadata	file 1972 -	2016

Wetlands......FWS National Wetlands Inventory 1977 - 2014



This map was produced to conform with the National Geospatial Program US Topo Product Standard, 2011. A metadata file associated with this product is draft version 0.6.19





ELLOREE, SC

2017

NSN. 76430163224K14144