




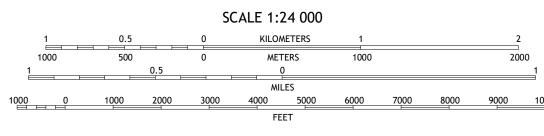
..FWS National Wetlands Inventory 1985 - 1989

Boundaries...

Wetlands...

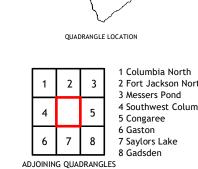


Grid Zone Designati 17S



CONTOUR INTERVAL 10 FEET NORTH AMERICAN VERTICAL DATUM OF 1988

This map was produced to conform with the National Geospatial Program US Topo Product Standard, 2011. A metadata file associated with this product is draft version 0.6.18



Secondary Hwy -

Interstate Route

Ramp

ROAD CLASSIFICATION

US Route

Local Road

State Route

4WD