




.....National Hydrography Dataset, 1899 -.....National Elevation Dataset,Multiple sources; see metadata file 2018 -

Wetlands Inventory 1989 - 2015

Produced by the United States Geological Survey

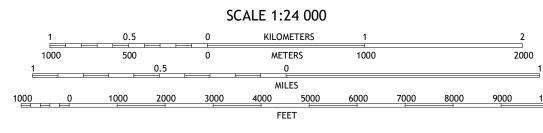
Hydrography.....

Boundaries...



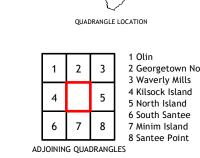
PS

Grid Zone Designati 17S



CONTOUR INTERVAL 20 FEET NORTH AMERICAN VERTICAL DATUM OF 1988

This map was produced to conform with the National Geospatial Program US Topo Product Standard, 2011. A metadata file associated with this product is draft version 0.6.18



ROAD CLASSIFICATION

US Route

Secondary Hwy

Interstate Route

Ramp

Local Road

State Route

4WD