
7.5-MINUTE SERIES






..FWS National Wetlands Inventory 1989 - 1994

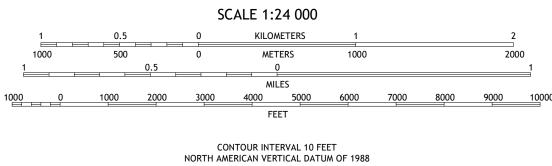
Produced by the United States Geological Survey

Boundaries...

Wetlands...

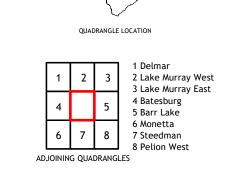


Grid Zone Designati 17S



This map was produced to conform with the National Geospatial Program US Topo Product Standard, 2011.

A metadata file associated with this product is draft version 0.6.18



GILBERT, SC

2020