


Produced by the United States Geological Survey
North American Datum of 1983 (NAD83)
World Geodetic System of 1984 (WGS84). Projection and
1 000-meter grid:Universal Transverse Mercator, Zone 17S

entering private lands.

Hydrography..... Contours.... Boundaries....

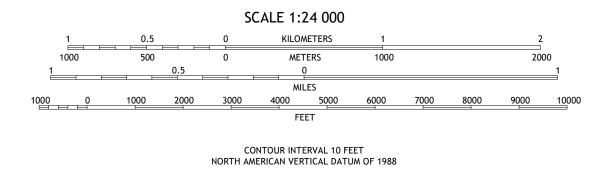
Imagery.... Roads..... Names.....



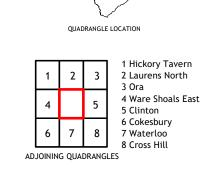
LU

Grid Zone Designation
17S

MU



This map was produced to conform with the National Geospatial Program US Topo Product Standard, 2011. A metadata file associated with this product is draft version 0.6.18



SOUTH CAROLINA