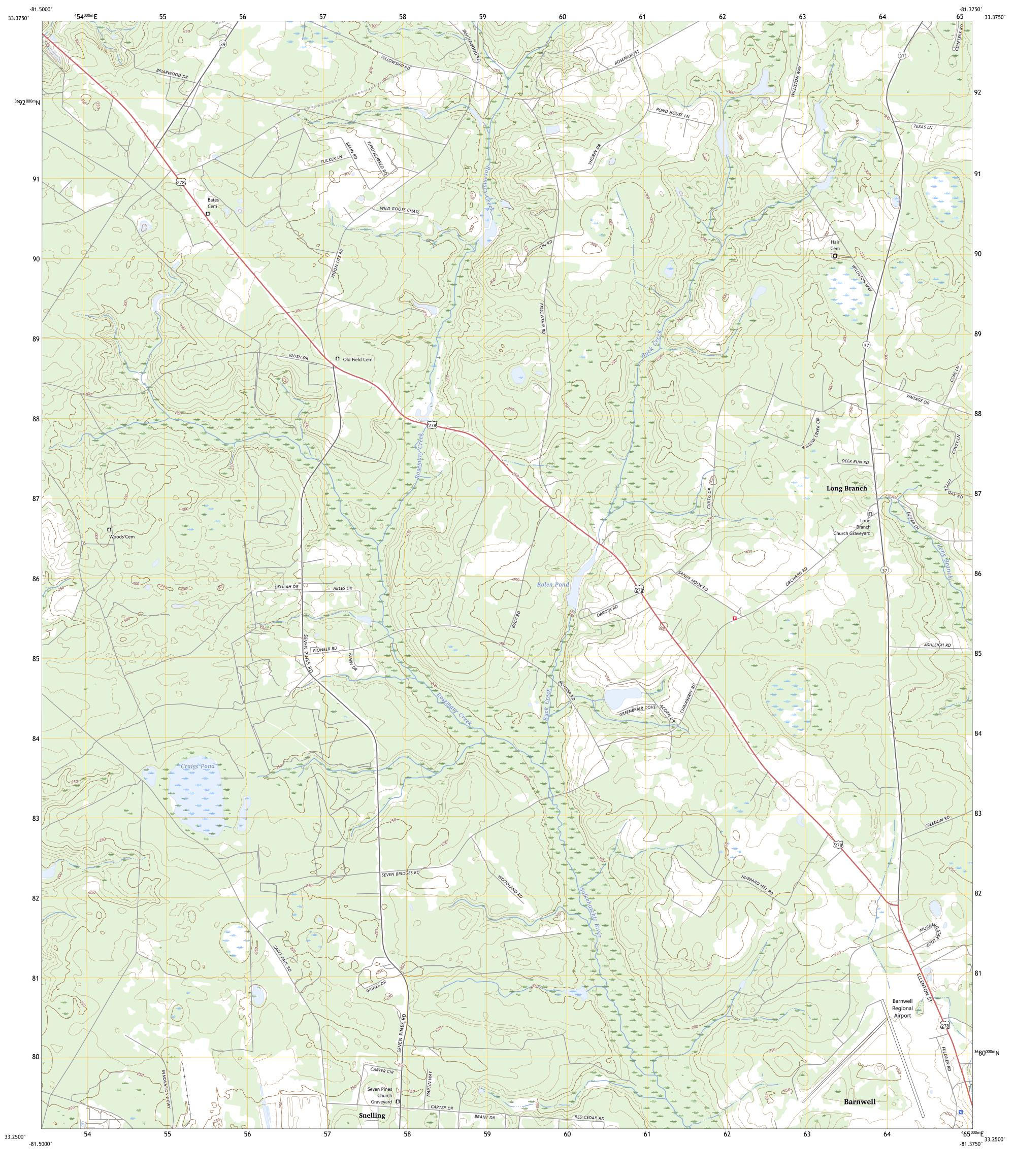
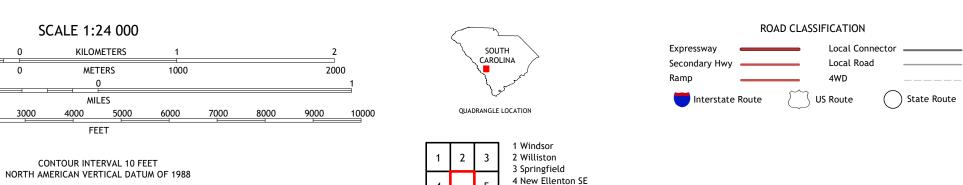
U.S. DEPARTMENT OF THE INTERIOR U.S. GEOLOGICAL SURVEY







..FWS National Wetlands Inventory Not Available

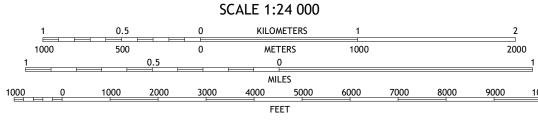
Produced by the United States Geological Survey

North American Datum of 1983 (NAD83) World Geodetic System of 1984 (WGS84). Projection and 1 000-meter grid:Universal Transverse Mercator, Zone 17S

Wetlands....

U.S. National Grid 100,000 - m Square ID

Grid Zone Designation 17S



This map was produced to conform with the National Geospatial Program US Topo Product Standard.