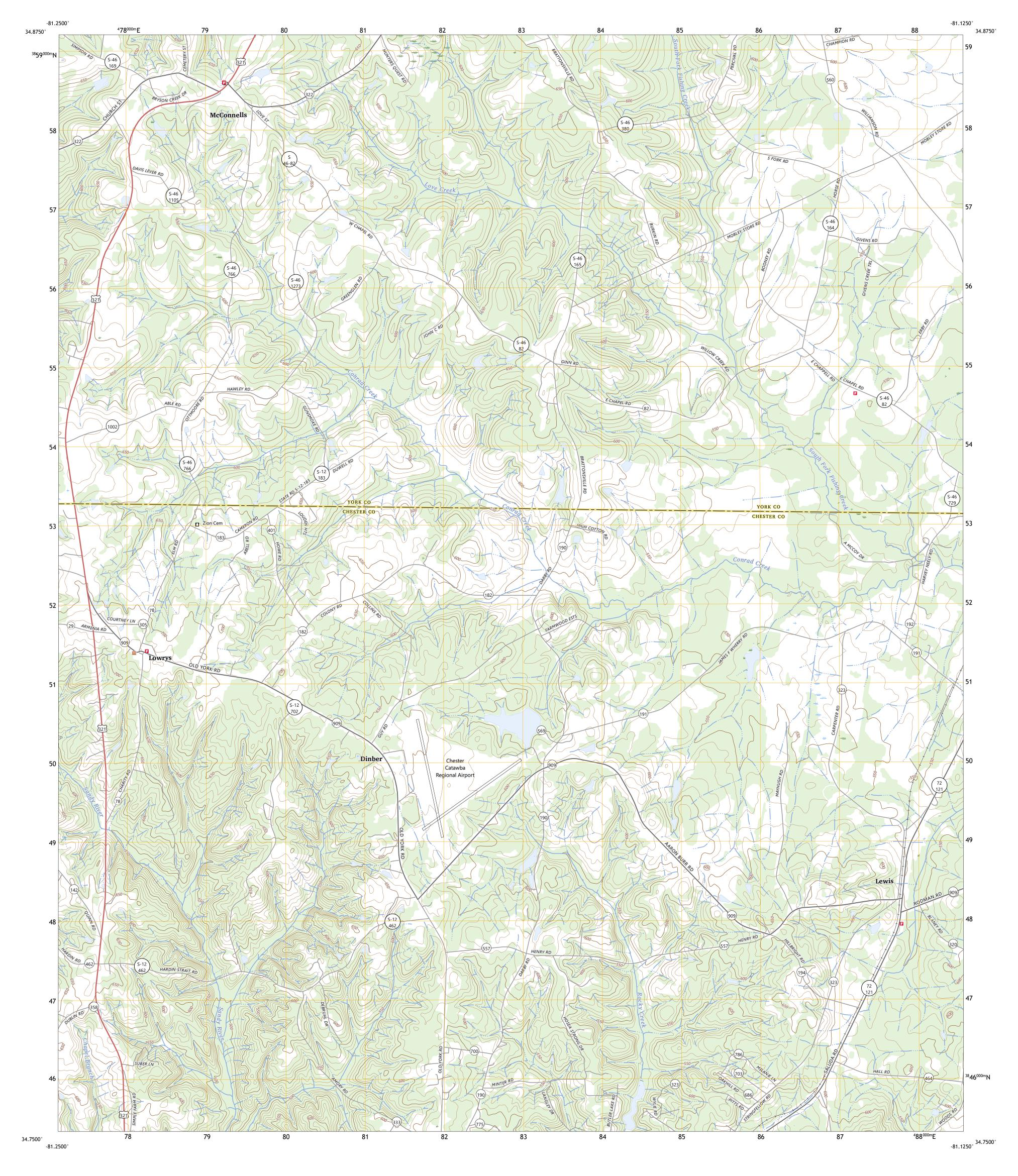




U.S. DEPARTMENT OF THE INTERIOR U.S. GEOLOGICAL SURVEY

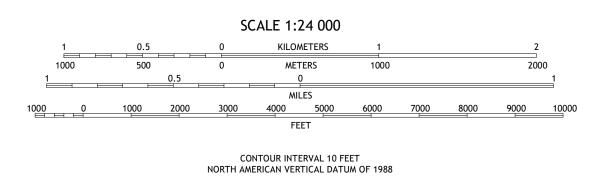




..FWS National Wetlands Inventory Not Available



Grid Zone Designation 17S



This map was produced to conform with the National Geospatial Program US Topo Product Standard.



ADJOINING QUADRANGLES

5 Edgemoor

8 Richburg

6 Baton Rouge 7 R 7 Chester

