


Produced by the United States Geological Survey

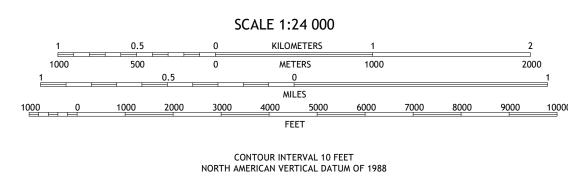
Wetlands...



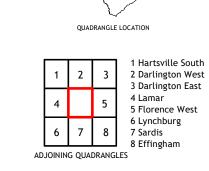
NT

Grid Zone Designati 17S

PT



This map was produced to conform with the National Geospatial Program US Topo Product Standard, 2011. A metadata file associated with this product is draft version 0.6.18



CAROLINA

Ramp