




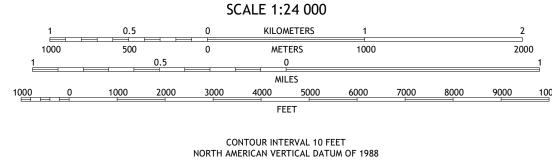
North American Datum of 1983 (NAD83) World Geodetic System of 1984 (WGS84). Projection and 1 000-meter grid:Universal Transverse Mercator, Zone 17S This map is not a legal document. Boundaries may be generalized for this map scale. Private lands within government reservations may not be shown. Obtain permission before entering private lands. .......NAIP, September 2017 - December 2017
U.S. Census Bureau, 2017
......GNIS, 1980 - 2020
nal Hydrography Dataset, 1899 - 2018
..National Elevation Dataset, 2011
see metadata file 2018 - 2019 Imagery.... Roads..... Names..... ......National Hydrography Dataset, 1899 -......National Elevation Dataset, ....Multiple sources; see metadata file 2018 -Hydrography.....

Boundaries...

Wetlands...

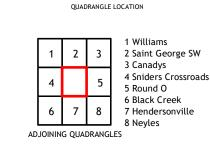


Grid Zone Designati 17S



This map was produced to conform with the National Geospatial Program US Topo Product Standard, 2011.

A metadata file associated with this product is draft version 0.6.18



SOUTH CAROLINA

Local Connector ——

State Route

Local Road

4WD

US Route

Secondary Hwy -

Interstate Route

Ramp