



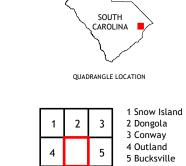
..FWS National Wetlands Inventory 1994 - 2006



Grid Zone Designation 17S



This map was produced to conform with the National Geospatial Program US Topo Product Standard, 2011. A metadata file associated with this product is draft version 0.6.18



ADJOINING QUADRANGLES

6 Carvers Bay 7 Plantersville

8 Brookgreen

